Appendix 2 -Built Heritage Study List

Aotea Great Barrier Island

May 2019



Prepared by Megan Walker and Robert Brassey



© 2019 Auckland Council

This publication is provided strictly subject to Auckland Council's copyright and other intellectual property rights (if any) in the publication. Users of the publication may only access, reproduce and use the publication, in a secure digital medium or hard copy, for responsible genuine non-commercial purposes relating to personal, public service or educational purposes, provided that the publication is only ever accurately reproduced and proper attribution of its source, publication date and authorship is attached to any use or reproduction. This publication must not be used in any way for any commercial purpose without the prior written consent of Auckland Council.

Auckland Council does not give any warranty whatsoever, including without limitation, as to the availability, accuracy, completeness, currency or reliability of the information or data (including third party data) made available via the publication and expressly disclaim (to the maximum extent permitted in law) all liability for any damage or loss resulting from your use of, or reliance on the publication or the information and data provided via the publication. The publication, information, and data contained within it are provided on an "as is" basis.

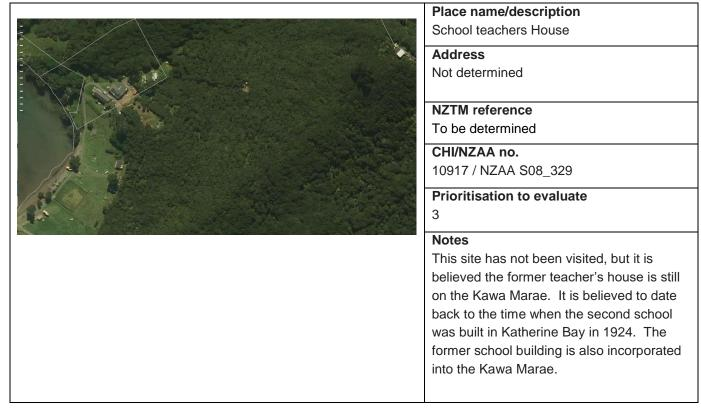
Cover image: Former school house (Auckland Council 2018).

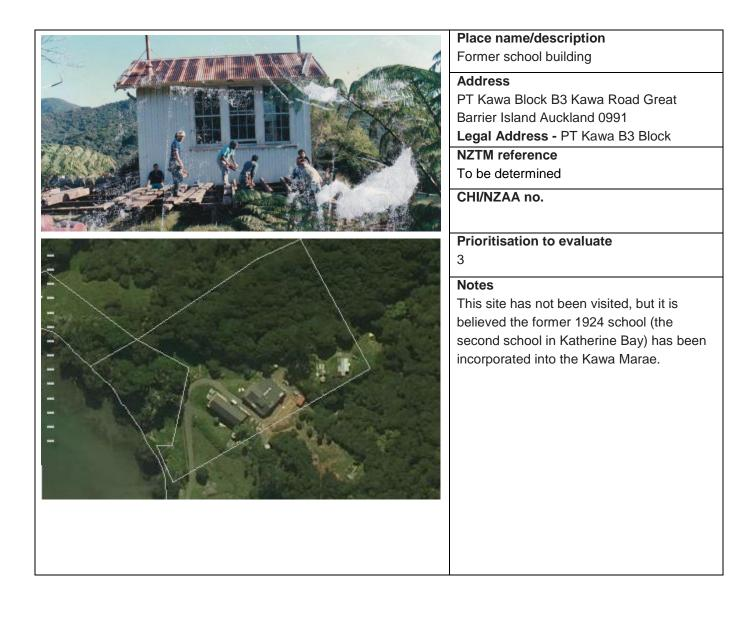
Study List - This list may not identify all historic structures on Aotea – Great Barrier Island and in some cases the properties are identified only by an aerial due to time on the island and resource constraints.

Katherine Bay - Motairehe

Place name/description Villa and modified bungalow? -Address PT Motairehe Road Motairehe Road Great Barrier Island 0991 Legal description - PT MO 1 NZTM reference NZTM > Easting: 1813759.48, Northing: 6000343.31 CHI/NZAA no. Prioritisation to evaluate 3 Notes Possibly both houses brought on to island. No record of built heritage in CHI only house sites. INDR

Katherine Bay - Kawa





Nagle Cove



Place name/description House

Address

Lot 5 DP 75765 Nagle Cove Great Barrier Island Auckland 0991

Legal Address - Lot 5 DP 75765

NZTM reference

NZTM > Easting: 1808789.38, Northing: 5998122.51


CHI/NZAA no.

Prioritisation to evaluate

Notes

3

This site has not been visited but has been detected via an aerial. It appears to be a square fronted villa or cottage with a verandah. It is unknown who owned it but it is close to the area where John and Susan Moor lived.



Former Moor woolshed

Address To be determined Legal Address -

NZTM reference To be determined

CHI/NZAA no. 12275

Prioritisation to evaluate

Notes


This site has not been visited. It is the site of the former homestead of John and Susan Moor. It is believed the house was destroyed by fire in the 1900s. The Moors leased land here in 1859.

Norfolk Pines on the property date from early occupation along with Morton Bay Figs (CHI record dated 1996).

The woolshed on the property is said to date from the Moor occupation and is believed to have been built with some of the timber from the Wairarapa.

In 1996, Brenda Sewell reported that on the walls of the woolshed are "*'Cheviot stud'* sheep ear tags with the name Nagle Cove. There is an old concrete sheep dip with Mulberry tree alongside."





Villa

Address

Lot 1 DP 360576 Nagle Cove Great Barrier Island Auckland 0991

Legal Address - Lot 1 DP 360576

NZTM reference

NZTM > Easting: 1808719.56, Northing: 5997587.7

CHI/NZAA no.

Prioritisation to evaluate

1

Notes

This site has not been visited. This was once the property of early settlers the Moors. It is possible this house was built in the 1910s when the owners of the property at that time, Joshua Williams and his wife Ivy (daughter of Fanny and Alfred Osborne), lost their house in a fire in 1912. It was then owned by the Blyths. (Auckland Star, 28 October 1912)

This is the site of John Gillies shipyard which operated between 1841 1nd 1848. Gillies built the largest sailing vessel to be constructed in New Zealand, the *Stirlingshire* around 1843. He also built the *Rory O'More* in 1841.

Port Fitzroy



c1910 Auckland Museum

Place name/description

Glenfern Address

20 Glenfern Road Great Barrier Island Auckland 0991 Legal Address - Lot 2 DP 13669, Lot 1

DP 58372

NZTM reference

NZTM > Easting: 1812111.45, Northing: 5995397.64

CHI/NZAA no.

Prioritisation to evaluate

Notes

1

Edward and Annie Paddison's eldest son Joseph married Alice Paultridge in 1900 and built Glenfern on the land owned by the Paddisons, facing Port Fitzroy. Glenfern was used as a boarding house in the summer. Joe Paddison was involved in building the kauri dams on the island for the logging business. Alice worked as a teacher at Okiwi School in 1912 for the year it was open, schooling her three children there. Joseph Paddison died in 1933.

Their eldest daughter, Edna, married the son of Samuel Cooper, Reginald in 1934.¹ They moved into the guesthouse and managed it.


From around 1923, Glenfern operated the Port Fitzroy Post Office from a lean-to attached to the house. This was to continue for the next 40 years.

¹ New Zealand Herald, 3 November 1934, p1

Place name/description Le Roy CottageAddress140 Kaiaraara Bay Road Legal Address – PT Land on DP15515NZTM reference NZTM > Easting: 1812352, Northing: 5994190CHI/NZAA no.Prioritisation to evaluate 2Notes This cottage was built around 1910 by the Le Roy family. The house has been extensively modified but remains an important part of the history of the early families on the island.
Place name/description Nurses CottageAddress - 2077 Aotea Road Legal Address - PT LAND ON DP 13504 GNC454130.1 GZ 1989/2607.NZTM reference NZTM > Easting: 1812466, Northing: 5995235CHI/NZAA no.Prioritisation to evaluate 3Notes The nurse's cottage and clinic were built in 1954. It provides tangible evidence of the history of the health industry on Great Barrier Island.

	Place name/description
and the second sec	Former Church hall/Port Fitzroy
A CONTRACTOR OF	School/Army mess hall
	Address
	2039 Aotea Road Great Barrier Island
	Auckland 0991
	Legal Address - Lot 1 DP 133302, PT
	Old Land 401
	NZTM reference
	NZTM > Easting: 1812606, Northing:
	5995412
	CHI/NZAA no.
	10931 and 10932
	Prioritisation to evaluate
	3
	3
	Notes
	Built in 1926 as a church hall. The land
	was provided by the Warren family and
	materials were provided by the Anglican
	Church. The local community provided the
	labour. The hall was also used for a part
	time school and then later as the army
	mess hall during WWII.
 Construction of the second seco	
	Place name/description
	Man of War Passage Observation Post
	Address
	Legal Address - TBC
	Legal Address - TBC NZTM reference
	Legal Address - TBC
	Legal Address - TBC NZTM reference TBC
	Legal Address - TBC NZTM reference
	Legal Address - TBC NZTM reference TBC CHI/NZAA no. 12262
	Legal Address - TBC NZTM reference TBC CHI/NZAA no.
	Legal Address - TBC NZTM reference TBC CHI/NZAA no. 12262 Prioritisation to evaluate 1
	Legal Address - TBC NZTM reference TBC CHI/NZAA no. 12262 Prioritisation to evaluate 1 Notes
	Legal Address - TBC NZTM reference TBC CHI/NZAA no. 12262 Prioritisation to evaluate 1 Notes A controlled mining station was
	Legal Address - TBC NZTM reference TBC CHI/NZAA no. 12262 Prioritisation to evaluate 1 Notes A controlled mining station was established on the southern side of Man of
	Legal Address - TBC NZTM reference TBC CHI/NZAA no. 12262 Prioritisation to evaluate 1 Notes A controlled mining station was established on the southern side of Man of War Passage into Port Fitzroy to control
	Legal Address - TBC NZTM reference TBC CHI/NZAA no. 12262 Prioritisation to evaluate 1 Notes A controlled mining station was established on the southern side of Man of War Passage into Port Fitzroy to control the minefield moored in the passage. The
<image/>	Legal Address - TBC NZTM reference TBC CHI/NZAA no. 12262 Prioritisation to evaluate 1 Notes A controlled mining station was established on the southern side of Man of War Passage into Port Fitzroy to control the minefield moored in the passage. The station included a concrete observation
<image/>	Legal Address - TBCNZTM referenceTBCCHI/NZAA no.12262Prioritisation to evaluate1NotesA controlled mining station wasestablished on the southern side of Man ofWar Passage into Port Fitzroy to controlthe minefield moored in the passage. Thestation included a concrete observationpost from which the minefield was
<image/>	Legal Address - TBCNZTM referenceTBCCHI/NZAA no.12262Prioritisation to evaluate1NotesA controlled mining station wasestablished on the southern side of Man ofWar Passage into Port Fitzroy to controlthe minefield moored in the passage. Thestation included a concrete observationpost from which the minefield wascontrolled, together with huts for
<image/>	Legal Address - TBCNZTM referenceTBCCHI/NZAA no.12262Prioritisation to evaluate1NotesA controlled mining station wasestablished on the southern side of Man ofWar Passage into Port Fitzroy to controlthe minefield moored in the passage. Thestation included a concrete observationpost from which the minefield wascontrolled, together with huts foraccommodation. The observation post was
<image/>	Legal Address - TBCNZTM referenceTBCCHI/NZAA no.12262Prioritisation to evaluate1NotesA controlled mining station wasestablished on the southern side of Man ofWar Passage into Port Fitzroy to controlthe minefield moored in the passage. Thestation included a concrete observationpost from which the minefield wascontrolled, together with huts foraccommodation. The observation post wasstrongly built to protect the personal and
<image/>	Legal Address - TBCNZTM referenceTBCCHI/NZAA no.12262Prioritisation to evaluate1NotesA controlled mining station wasestablished on the southern side of Man ofWar Passage into Port Fitzroy to controlthe minefield moored in the passage. Thestation included a concrete observationpost from which the minefield wascontrolled, together with huts foraccommodation. The observation post was

Okiwi



Place name/description Mabey property

Address

766 Mabey Road Okiwi Legal Address -Lot 3 DP 489290 NZTM reference TBC

CHI/NZAA no.

10900 / S08_283

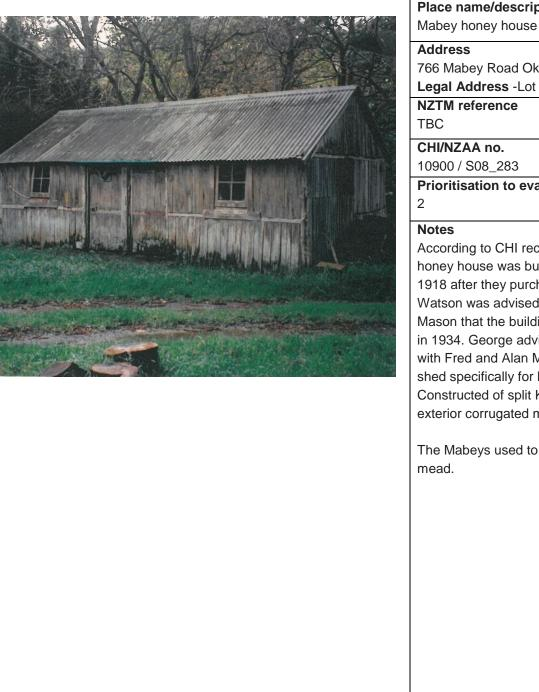
Prioritisation to evaluate

2

Notes

The CHI records this place as being a home built by the Jensen family around 1912-1914 reportedly using some of the timber from the Edlington house which was destroyed by fire in 1912. It was originally a traditional square plan house but has since undergone many additions and alterations.

There are historic farm buildings on the property that are notable including the Mabeys shearing shed and the milking shed. David Watson says the milking shed still has the milking cups and pipes in place. There is also the Mabey honey house which is mentioned below. The historic photograph taken is dated 1907 and is believed to be the Edlington homestead and its associated farm buildings.



766 Mabey Road Okiwi Legal Address -Lot 3 DP 489290 NZTM reference

CHI/NZAA no.

10900 / S08_283

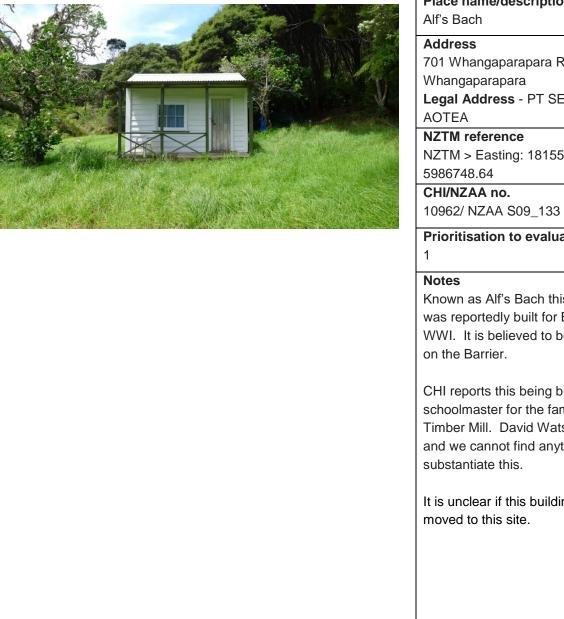
Prioritisation to evaluate

According to CHI records,² the Mabey honey house was built by the Mabeys in 1918 after they purchased the farm. David Watson was advised by islander, George Mason that the building was constructed in 1934. George advised that he, along with Fred and Alan Mabey, built the honey shed specifically for honey extraction. Constructed of split Kauri boards, with an exterior corrugated metal chimney flue.

The Mabeys used to produce honey

² CHI record 10901 reported in 1994

Whangaparapara



701 Whangaparapara Road Legal Address - PT SEC 3 Parish

NZTM > Easting: 1815590.66, Northing:

Prioritisation to evaluate

Known as Alf's Bach this small cottage was reportedly built for Bill Kilgour prior to WWI. It is believed to be the oldest bach

CHI reports this being built c1906 for the schoolmaster for the families of the Kauri Timber Mill. David Watson disputes this and we cannot find anything to

It is unclear if this building has been



Da Silva Bungalow

Address

743 and 747 Whangaparapara Road, Whangaparapara

Legal Address - Lot 1 DP 92290

NZTM reference

NZTM > Easting: 1815526.66, Northing: 5986456.73

CHI/NZAA no. 11428/ NZAA S09_149

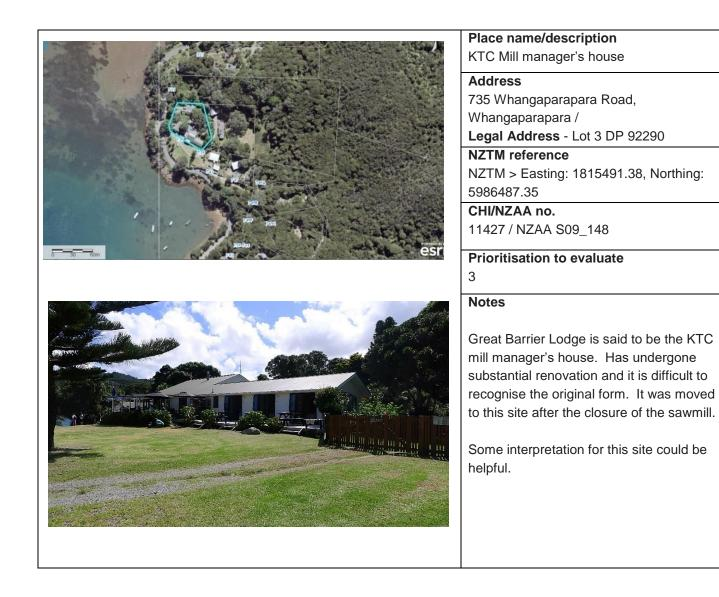
Prioritisation to evaluate

3

Notes

This bungalow used the recycled timber from the first church ever built on the island. This was the Catholic Church built for the families of the Kauri Timber Company.

Also reported there was a pigeon loft here.



Harataonga





Place name/description

Harataonga Homestead and burial ground

Address

270 Harataonga Road Great Barrier Island Auckland 0991 **Legal Address** - Lot 1 DP 85124, PT ALLOT 177 Parish AOTEA, PT ALLOT 3 Parish HARATAONGA, PT ALLOT 3 Parish HARATAONGA, ALLOT 1 Parish HARATAONGA, PT ALLOT 2 Parish HARATAONGA, PT ALLOT 2 Parish HARATAONGA, PT ALLOT 3 Parish HARATAONGA, PT ALLOT 3 Parish HARATAONGA

NZTM reference

NZTM > Easting: 1822898.51, Northing: 5994065.7

CHI/NZAA no.

11049 / NZAA T08_97 11046 / NZAA T08_94

Prioritisation to evaluate

Notes

1

Built in 1906 by William and Sarah Alcock. Substantially altered in the 1920s and renovated in the 1980s.

There are several trees on the site of interest including phoenix palms, Norfolk Island pines, magnolia, flame tree, grapefruit tree and jacaranda.

Above the homestead are the graves of the Alcock, Overton and Harrison families. The burial ground dates back to the 19th century.

Awana



Place name/description

Army drill hall (former)

Address 359 Aotea Road, Awana.

Legal Address - Lot 1 DP 22180

NZTM reference

NZTM > Easting: 1821707.28, Northing: 5991408.14

CHI/NZAA no.

Prioritisation to evaluate

2

Notes

This is an army drill hall built during WWII in Claris. After the war it became a community hall and was also used for church services and as the Kaitoke school prior to being moved to this location.

Place name/description
O'Shea Homestead
Address
349 - 359 Aotea Road, Awana,
Legal Address -Lot 2 DP22180, Lot 1 DP 22180
NZTM reference
TBC
CHI/NZAA no.
TBC
Prioritisation to evaluate
2
Notes
This house has not yet been visited and
assessed but is believed to date from the
early 1900s. As it is uncertain where this
house is located there is no aerial of the
house.
Diago nomo/deparintian
Place name/description
Curreen house
-
Curreen house
Curreen house Address
Curreen house Address 219 Aotea Road, Awana,
Curreen house Address 219 Aotea Road, Awana, Legal Address – PT ALLOT 186 Parish,
Curreen house Address 219 Aotea Road, Awana, Legal Address – PT ALLOT 186 Parish, Lot 1 DP 317132 NZTM reference
Curreen house Address 219 Aotea Road, Awana, Legal Address – PT ALLOT 186 Parish, Lot 1 DP 317132
Curreen house Address 219 Aotea Road, Awana, Legal Address – PT ALLOT 186 Parish, Lot 1 DP 317132 NZTM reference NZTM > Easting: 1821858.56, Northing: 5990976.21
Curreen house Address 219 Aotea Road, Awana, Legal Address – PT ALLOT 186 Parish, Lot 1 DP 317132 NZTM reference NZTM > Easting: 1821858.56, Northing:
Curreen house Address 219 Aotea Road, Awana, Legal Address – PT ALLOT 186 Parish, Lot 1 DP 317132 NZTM reference NZTM > Easting: 1821858.56, Northing: 5990976.21 CHI/NZAA no. 13504
Curreen house Address 219 Aotea Road, Awana, Legal Address – PT ALLOT 186 Parish, Lot 1 DP 317132 NZTM reference NZTM > Easting: 1821858.56, Northing: 5990976.21 CHI/NZAA no.
Curreen house Address 219 Aotea Road, Awana, Legal Address – PT ALLOT 186 Parish, Lot 1 DP 317132 NZTM reference NZTM > Easting: 1821858.56, Northing: 5990976.21 CHI/NZAA no. 13504 Prioritisation to evaluate 2
Curreen house Address 219 Aotea Road, Awana, Legal Address – PT ALLOT 186 Parish, Lot 1 DP 317132 NZTM reference NZTM > Easting: 1821858.56, Northing: 5990976.21 CHI/NZAA no. 13504 Prioritisation to evaluate 2 Notes
Curreen house Address Address 219 Aotea Road, Awana, Legal Address – PT ALLOT 186 Parish, Lot 1 DP 317132 NZTM reference NZTM > Easting: 1821858.56, Northing: 5990976.21 CHI/NZAA no. 13504 Prioritisation to evaluate 2 Notes This house has not been visited. The CHI
Curreen house Address 219 Aotea Road, Awana, Legal Address – PT ALLOT 186 Parish, Lot 1 DP 317132 NZTM reference NZTM > Easting: 1821858.56, Northing: 5990976.21 CHI/NZAA no. 13504 Prioritisation to evaluate 2 Notes This house has not been visited. The CHI reports the house as being built by
Curreen house Address 219 Aotea Road, Awana, Legal Address – PT ALLOT 186 Parish, Lot 1 DP 317132 NZTM reference NZTM > Easting: 1821858.56, Northing: 5990976.21 CHI/NZAA no. 13504 Prioritisation to evaluate 2 Notes This house has not been visited. The CHI reports the house as being built by William and Anne Curreen. They arrived
Curreen house Address 219 Aotea Road, Awana, Legal Address – PT ALLOT 186 Parish, Lot 1 DP 317132 NZTM reference NZTM > Easting: 1821858.56, Northing: 5990976.21 CHI/NZAA no. 13504 Prioritisation to evaluate 2 Notes This house has not been visited. The CHI reports the house as being built by William and Anne Curreen. They arrived on Great Barrier Island in 1922 and built
Curreen house Address 219 Aotea Road, Awana, Legal Address – PT ALLOT 186 Parish, Lot 1 DP 317132 NZTM reference NZTM > Easting: 1821858.56, Northing: 5990976.21 CHI/NZAA no. 13504 Prioritisation to evaluate 2 Notes This house has not been visited. The CHI reports the house as being built by William and Anne Curreen. They arrived on Great Barrier Island in 1922 and built the bungalow around 1930. The CHI
Curreen house Address 219 Aotea Road, Awana, Legal Address – PT ALLOT 186 Parish, Lot 1 DP 317132 NZTM reference NZTM > Easting: 1821858.56, Northing: 5990976.21 CHI/NZAA no. 13504 Prioritisation to evaluate 2 Notes This house has not been visited. The CHI reports the house as being built by William and Anne Curreen. They arrived on Great Barrier Island in 1922 and built the bungalow around 1930. The CHI reports an old shed behind the house built
Curreen house Address 219 Aotea Road, Awana, Legal Address – PT ALLOT 186 Parish, Lot 1 DP 317132 NZTM reference NZTM > Easting: 1821858.56, Northing: 5990976.21 CHI/NZAA no. 13504 Prioritisation to evaluate 2 Notes This house has not been visited. The CHI reports the house as being built by William and Anne Curreen. They arrived on Great Barrier Island in 1922 and built the bungalow around 1930. The CHI
Curreen house Address 219 Aotea Road, Awana, Legal Address – PT ALLOT 186 Parish, Lot 1 DP 317132 NZTM reference NZTM > Easting: 1821858.56, Northing: 5990976.21 CHI/NZAA no. 13504 Prioritisation to evaluate 2 Notes This house has not been visited. The CHI reports the house as being built by William and Anne Curreen. They arrived on Great Barrier Island in 1922 and built the bungalow around 1930. The CHI reports an old shed behind the house built
Curreen house Address 219 Aotea Road, Awana, Legal Address – PT ALLOT 186 Parish, Lot 1 DP 317132 NZTM reference NZTM > Easting: 1821858.56, Northing: 5990976.21 CHI/NZAA no. 13504 Prioritisation to evaluate 2 Notes This house has not been visited. The CHI reports the house as being built by William and Anne Curreen. They arrived on Great Barrier Island in 1922 and built the bungalow around 1930. The CHI reports an old shed behind the house built



Place name/description Menzies House/ Former KTC house.

Address 219 Aotea Road Awana Bay Legal Address - PT ALLOT 186 Parish AOTEA, Lot 1 DP 317132

NZTM reference NZTM > Easting: 1822206.33, Northing:

5990184.04 9 CHI/NZAA no.

13502

Prioritisation to evaluate

2

Notes

This house was, reportedly, a KTC mill house at Whangaparapara and is believed to have been relocated around 1924 by barge to the eastern side of the island. It became the home of Mr and Mrs Menzies prior to being re-relocated to the Curreen property. The Menzies arrived in Awana in 1911 to farm on the Barrier after trying the Waikato region. They lived in their barn for years before they acquired this house. The house is a transitional bungalow style.

Blind Bay/Okupu



 Place name/description

 Bungalow

 Address

 328 Blind Bay Road, Okupu

 Legal Address - Lot 5 DP 51508

 NZTM reference

 NZTM > Easting: 1819005.86, Northing:

 5984882.12

 CHI/NZAA no.

 Prioritisation to evaluate

 3

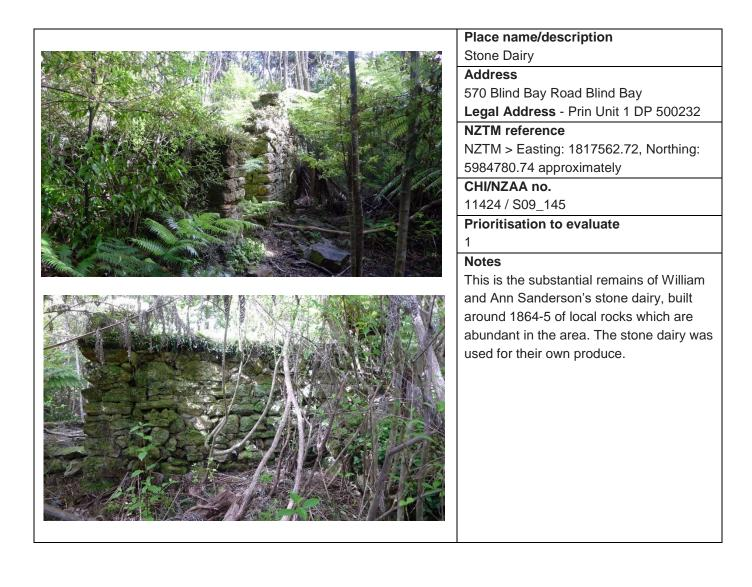
 Notes


 1930s? Bungalow style bach or 50s bach

 with bungalow joinery from another

 house?

	Place name/description
	Blind Bay Road Stone Bridges
The second s	Address
	Blind Bay Road
	NZTM reference
	CHI/NZAA no.
	Prioritisation to evaluate
A AVATAL AND	Notes
	These stone bridges were built in the
	1930s by locals possibly as part of a
	depression labour scheme.





Sanderson Homestead (former)

Address 641 Blind Bay Road Blind Bay Lot 6 DP 68556

NZTM reference

NZTM > Easting: 1817592.52, Northing: 5984362.93

CHI/NZAA no.

11435

Prioritisation to evaluate

Notes

1

The property was purchased by the William Sanderson in 1880.³ It appears he conveyed some of the property to his son Ben Sanderson in 1881.⁴ It was around this property that brothers William and Ben Sanderson discovered silver and as a result initiated the mining industry on the Barrier. Reportedly the remains of the old silver mine are somewhere on this property.⁵ Ben Sanderson became the local dentist.⁶ When Ben Sanderson died in 1917, this property was conveyed to John Sanderson, known as Toby Sanderson. It was Toby Sanderson who lived in this house with his wife Mary and their children Bill and Phyllis Sanderson. Ben Sanderson says this house was built in Rapid Bay and then dismantled and rebuilt in its current position around the early 1900s. He operated the post office from a small building on the western side of the house.

³ Deeds Index ID33

⁴ ibid

⁵ Island on the Skyline, Great Barrier Island, Molly Elliott, p116

⁶ Island on the Skyline, Great Barrier Island, Molly Elliott, p116



Okupu Wharf and sea walls

Address Blind Bay Road Blind Bay

NZTM reference

NZTM > Easting: 1817533.55, Northing: 5984036

CHI/NZAA no.

11430

Prioritisation to evaluate 2

Notes

The first wharf was built on this site in the 1860s. It was built to service the central part of the island and was in constant use until the Whangaparapara wharf was built around 1900. The current wharf was built in 1940. CHI reports the wharf and the stone bridges were built under the supervision of roading engineer Mr Dewsnap as part of a road upgrade project on the Barrier.

William (Bill) Owen who had purchased the Sanderson property in Okupu, had started up a fish packing plant in the 1960s which gave the wharf a commercial use until the plant closed down in the 1980s.

Kaitoke


Place name/description
Tom Blackwell's Honey House (former)
Address
Sugarloaf Road
NZTM reference
NZTM > Easting: 1823507.55, Northing:
5984719.6
CHI/NZAA no.
Prioritisation to evaluate
3
Notes
Formerly Tom Blackwell's honey shed,
this building was extended to become the
home of his son Walter Blackwell.

Medlands



	Place name/description
	Medlands woolshed/sawmill
	Address
	55 Sandhills Road, Medlands
	Legal Address - Lot 11 DP 127112
	NZTM reference
	NZTM > Easting: 1824251.89, Northing:
	5983194.97
	CHI/NZAA no.
	12393/ NZAA T09_172
	Prioritisation to evaluate
	2
	Notes
	This building is the former woolshed and
	sawmill on <mark>George</mark> Medland's farm. The
	floorboards are reportedly deck timbers
	from the 1922 wreck of the Wiltshire. The
	building may be earlier and these were
	added later. The interior walls are of pit
	sawn timber.
	Place name/description
2 Contraction of the second	Medlands Washhouse (former)
	Address
	101 Sandhills Road, Medlands Beach
	Legal Address - Lot 2 DP 36130, Lot 6
	DP 56080
	NZTM reference
	NZTM > Easting: 1824081.76, Northing:
	5983385.72
	CHI/NZAA no.
	12397 / T09_176
	Prioritisation to evaluate
	3
	Notes
	Relocated to from the family home
	Woolstone, this building was the
	Medlands wash house. It is now used as
	C C
	Medlands wash house. It is now used as

	Place name/description
	Medland Creamery (former)
	Address
	101 Sandhills Road, Medlands Beach
	Legal Address - Lot 2 DP 36130, Lot 6
	DP 56080
	NZTM reference
	NZTM > Easting: 1824081.76, Northing:
	5983385.72
	CHI/NZAA no.
	12397 / T09_176
	Prioritisation to evaluate
	3
	Notes
	Relocated to Grace Bensons former
	property from the family home Woolstone,
	this building was the Medlands creamery.
	Place name/description
	John Medland's home (former)
	Address
	499 Medlands Road
	Legal Address - Lot 1 DP 55936
	NZTM reference
a second second second second	NZTM > Easting: 1823896.27, Northing:
the second of the second second second	5982904.72
	CHI/NZAA no.
	Prioritisation to evaluate
A REAL PROPERTY OF A REAL PROPER	2
	Notes
	This bungalow was the home of John
	Medland, the eldest son of Thomas and
	Elizabeth Medland. Built in the 1920s this
A ASSALLE 1	home has original bungalow features.
Same and the the second se	
in an a second	



Place name/description Mitchener Homestead?

Address

112 Mitchener Road Legal Address - ALLOT NW74 Parish AOTEA, ALLOT M76 Parish AOTEA, ALLOT SE76 Parish AOTEA

NZTM reference

NZTM > Easting: 1824964, Northing: 5982254.

CHI/NZAA no.

Prioritisation to evaluate

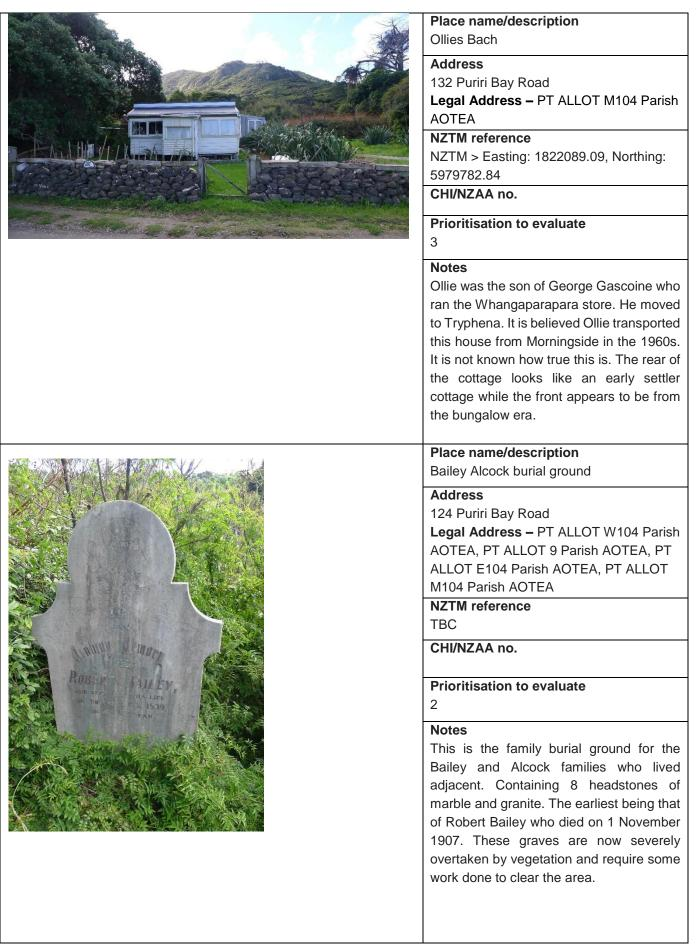
3

Notes

This appears to be a square bungalow style house with farm buildings of an unknown date. With a driveway at the end of Mitchener Road it is believed to be the Mitchener family homestead and is still in the ownership of the Mitchener family.

Tryphena





	Place name/description
	First school house
	Address
	1 Medlands Road, Tryphena
	Legal Address - ALLOT 248 Parish
	AOTEA
	NZTM reference
	NZTM > Easting: 1823243.79, Northing:
	5979847.56
	CHI/NZAA no.
	12422
	Prioritisation to evaluate
	Notes
	This is the first formal school house built
	on Great Barrier, built in 1884. It is typical
	of the Educational institutional
	architecture of country schools at that
	time. It was once scheduled in the 1976
	and 1986 District Schemes. It is a
	significant example of school architecture and has an important association with the
	early education on Great Barrier Island
	and the life of settlers.
	Place name/description
	Blackwell's shearing shed
	Address
	12 Medland Road Tryphena
	Legal Address - PT ALLOT 8 Parish
	AOTEA, Part NP ALLOT 29 Parish
	AOTEA, Pt Lot 2 DP 22720, Pt Lot 3 DP
	22720
	NZTM reference
	NZTM > Easting: 1823414.51, Northing:
	5980047.98
	CHI/NZAA no.
	Prioritisation to evaluate
	3
	Notes
	Believed to have been relocated, this was
	Tom Blackwell's shearing shed.
	· · · · · · · · · · · · · · · · · · ·



Place name/description Ox Park

Address

12 Medland Road

Legal Address – PT ALLOT 8 Parish AOTEA, PT ALLT N29 PARH AOTEA, Pt Lot 2 DP22720, Pt Lot 3 DP22720

NZTM reference

NZTM > Easting: 1823357.29, Northing: 5979937.86

CHI/NZAA no.

12398/12406 NZAA T09_177 /T09_185 Prioritisation to evaluate

Notes

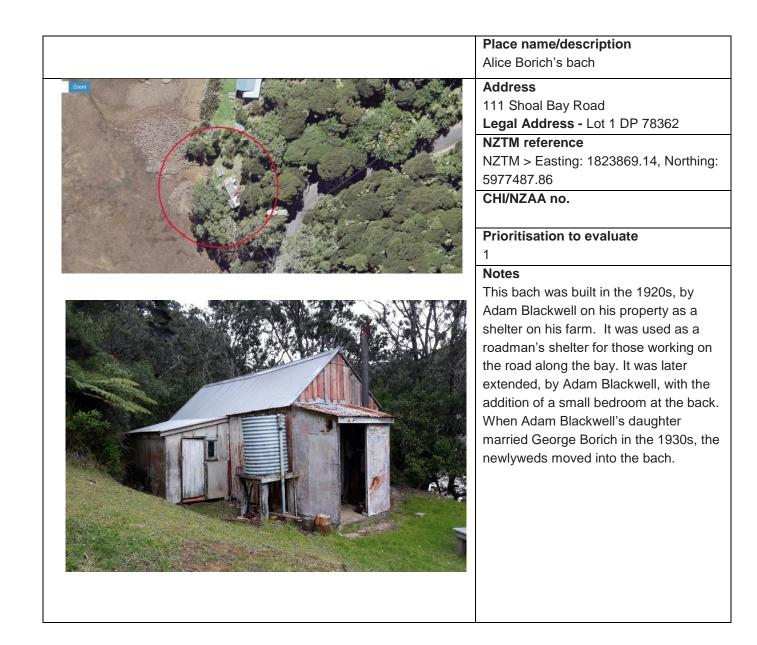
1

The Blackwell homestead is an extremely significant example of early colonial architecture and an important representative of the early history of the island. The interior is also significant as it has retained many original features. This has the potential of being scheduled as a Category A building. At present it requires a good deal of restoration work to conserve this important building.

Place name/descriptionFormer home of Jonathan Blackwell. Now the Currach PubAddress78 Blackwell DriveLegal Address – Lot 3 DP314556NZTM referenceNZTM > Easting: 1823429.09, Northing: 5979769.52CHI/NZAA no.12409 nzaaT09_188Prioritisation to evaluate
3 Notes Formerly the home of George and Elizabeth's son, Jonathan. The building has been extensively modified.
Place name/descriptionStone walls and sea wallsAddressAll over the islandNZTM referenceVariousCHI/NZAA no.
Prioritisation to evaluate 2 Notes There are several dry stone walls, and a good deal of the coastal area is enhanced by stone sea walls, some built during the depression. These are an important feature of the island's history. The sea walls are associated with the early road building around the west coast.



Place name/descriptionErnie Osborne's Honey shedAddress264 Shoal Bay RoadLegal Address - Lot 1 DP 49533NZTM referenceNZTM > Easting: 1824183.61, Northing:5978416CHI/NZAA no.13516 NZAA T09_229Prioritisation to evaluate2
Notes Ernie Osborne's Honey Shed. On Dr Derek Bell's property. This building has been relocated but is important as a reminder of the early honey sheds used in honey production on the island. Place name/description
Les Todd's Bungalow Address 264 Shoal Bay Road, Lot 1 DP 49533 NZTM reference NZTM > Easting: 1824160.6, Northing: 5978390.98 CHI/NZAA no. 13516 NZAA T09_229
Prioritisation to evaluate 2 Notes This house was built by Les Todd's father in 1929. It is reportedly built of timber from the Whangaparapara mill when it was demolished in 1922. The house has undergone alterations, but the original form still exists.



<image/>	Place name/descriptionAlice Borich's LaundryAddress111 Shoal Bay RoadLegal Address - Lot 1 DP 78362NZTM referenceNZTM > Easting: 1823869.14, Northing: 5977487.86CHI/NZAA no.Prioritisation to evaluate 3NotesThis is believed to be Alice Borich's laundry. It should at the very least be recorded as part of the history how Alice lived on the island when she married.
	Place name/description BachAddress111 Shoal Bay Road Legal Address - Lot 1 DP 78362NZTM reference NZTM > Easting: 1823869.14, Northing: 5977487.86CHI/NZAA no.Prioritisation to evaluate 3Notes A bach on the shoreline, close to Alice Borich's bach. It appears to have been built in the 1940s or 50s.

	Place name/description
	Ernie Osbornes home
	Address
	64 Cape Barrier Road Tryphena
	Legal Address – Lot 1 DP388530
	NZTM reference
	NZTM > Easting: 1824210.17, Northing:
	5976944.62
	CHI/NZAA no.
and the second sec	13520 NZAA T09_233
	Prioritisation to evaluate
	3
A de la constance de	Notes
	This was Ernie Osborne's bungalow that
E A	was built around 1915. The house has
	been substantially altered and extended,
	so much so that it no longer resembles a
	bungalow. There are features that still
	exist that reveal its original state.

Kaikoura Island – Bradshaw Cove



Place name/description Observation Post

Address

Bradshaw Cove Kaikoura Island Legal Address – SO1622 NZTM reference

TBC

CHI/NZAA no. 12286 NZAA S08 398

Prioritisation to evaluate

Notes

1

This is an excellent and intact example of a concrete observation post built during WWII from which a minefield was controlled. The interior of the building is very much intact and should also be considered for scheduling.



Place name/description

WWII military accommodation

Address Bradshaw Cove Kaikoura Island Legal Address – SO1622

NZTM reference NZTM > Easting: 1808803, Northing:

5994389 CHI/NZAA no.

12290 NZAA S08_402

Prioritisation to evaluate

Notes

1

These are accommodation huts used by the military during WWII associated with the observation post. They are typical institutional buildings of their time and the upper image shows a bungalow style verandah.

Although in need of restoration. They should be considered for evaluation as part of a group of military buildings associated with the war.

	Place name/description
	Bunker
	Address
	Bradshaw Cove Kaikoura Island
	Legal Address – SO1622
	NZTM reference
	TBC
	CHI/NZAA no.
	12290 NZAA S08_402
and the second s	Prioritisation to evaluate
	1
	Notes
	There are two underground bunkers of
	which one was used for an electricity
	generator. This generator not only
	provided power to Bradshaw Cove but
	acted as a backup source of power to the
	Moors Peak radar station via an undersea
	cable. An underwater telephone cable
	also connected Bradshaw Cove and
	Moors Peak.

The Arts Village, Claris

	Place name/description
	Gray's homestead
	Address
	80 Hector Sanderson Road
	Legal Address – ALLOT 255 Parish
	AOTEA, SO 53040
	NZTM reference
	NZTM > Easting: 1821588.86, Northing:
	5986246.11
	CHI/NZAA no.
	Prioritisation to evaluate
	3
	Notes
	This was once the Gray homestead built
	around 1922. The former home is an
	example of a late transitional villa with
	later additions.
	The building has been relocated to the
	Arts Village.

	Place name/description
	Mabey's homestead
	Address
	80 Hector Sanderson Road
EXHIBITION IF	Legal Address – ALLOT 255 Parish
	AOTEA, SO 53040
	NZTM reference
	NZTM > Easting: 1821599.07, Northing:
	5986269.43
	CHI/NZAA no.
	Prioritisation to evaluate
	3
	Notes
	This was once the Mabey homestead
	built around the early 1910s. The former
	home is an example of a typical square
	fronted villa.
	The building has been relocated to the
	Arts Village.
	Place name/description
	Tryphena schoolteachers house
	Address
	80 Hector Sanderson Road
	Legal Address – ALLOT 255 Parish
	AOTEA, SO 53040
	NZTM reference
	NZTM > Easting: 1821614.19, Northing:
	5986252.54
	CHI/NZAA no.
	Delevitientien te see beste
	Prioritisation to evaluate
	3
	Notes
	This was once the schoolteachers house
	for the school at Tryphena. The building
	looks to be extensively modified. Further
	research would be necessary to gain
	more knowledge of this building.
	The building has been relocated to the
	Arts Village.