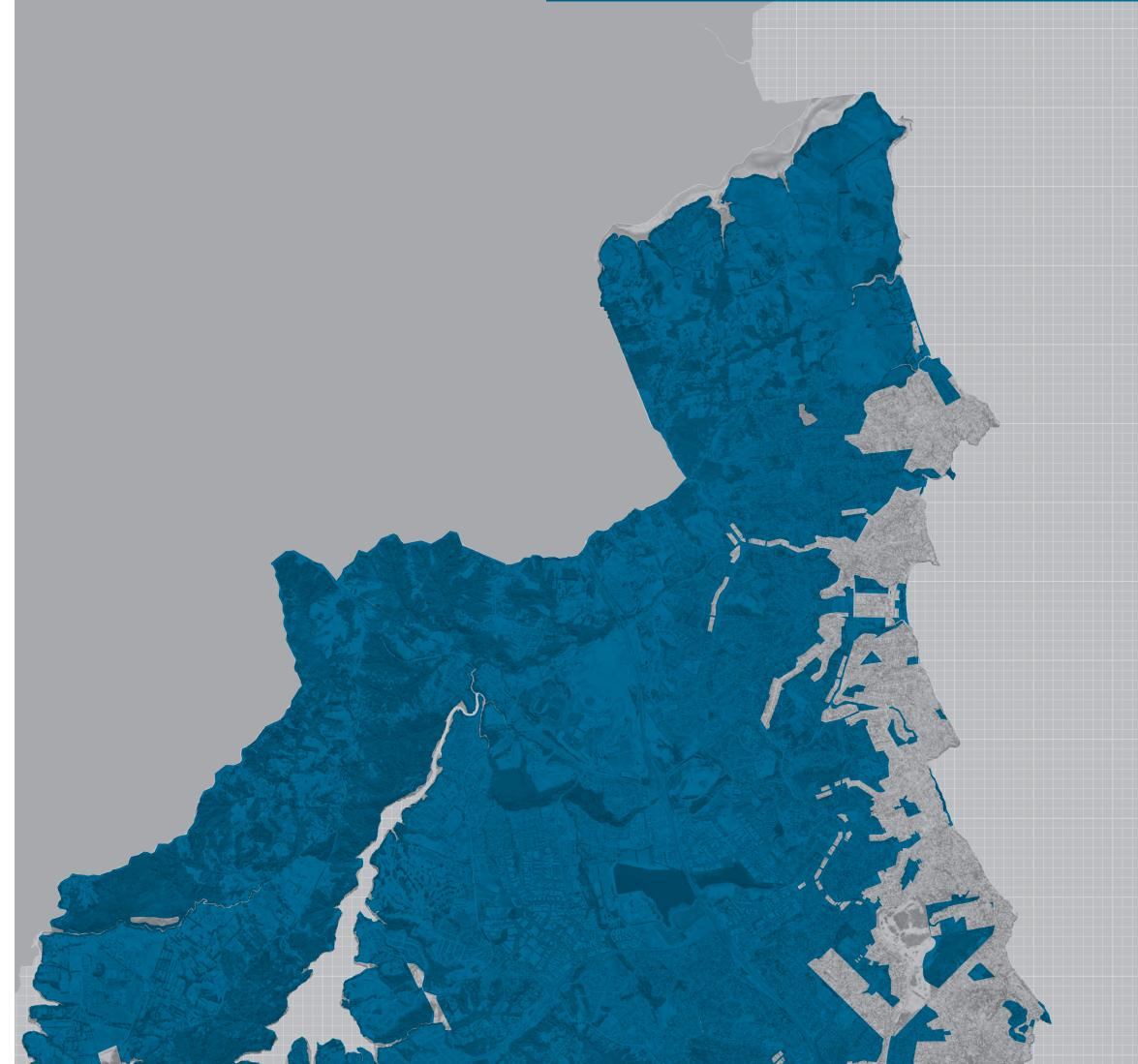
THEMATIC HERITAGE OVERVIEW AGRICULTURE/HORTICULTURE/UNDEVELOPED LAND/PUBLIC OPEN SPACE 1960 - PRESENT



THEMATIC HERITAGE OVERVIEW AGRICULTURE/HORTICULTURE/UNDEVELOPED LAND/PUBLIC OPEN SPACE 1919-1959

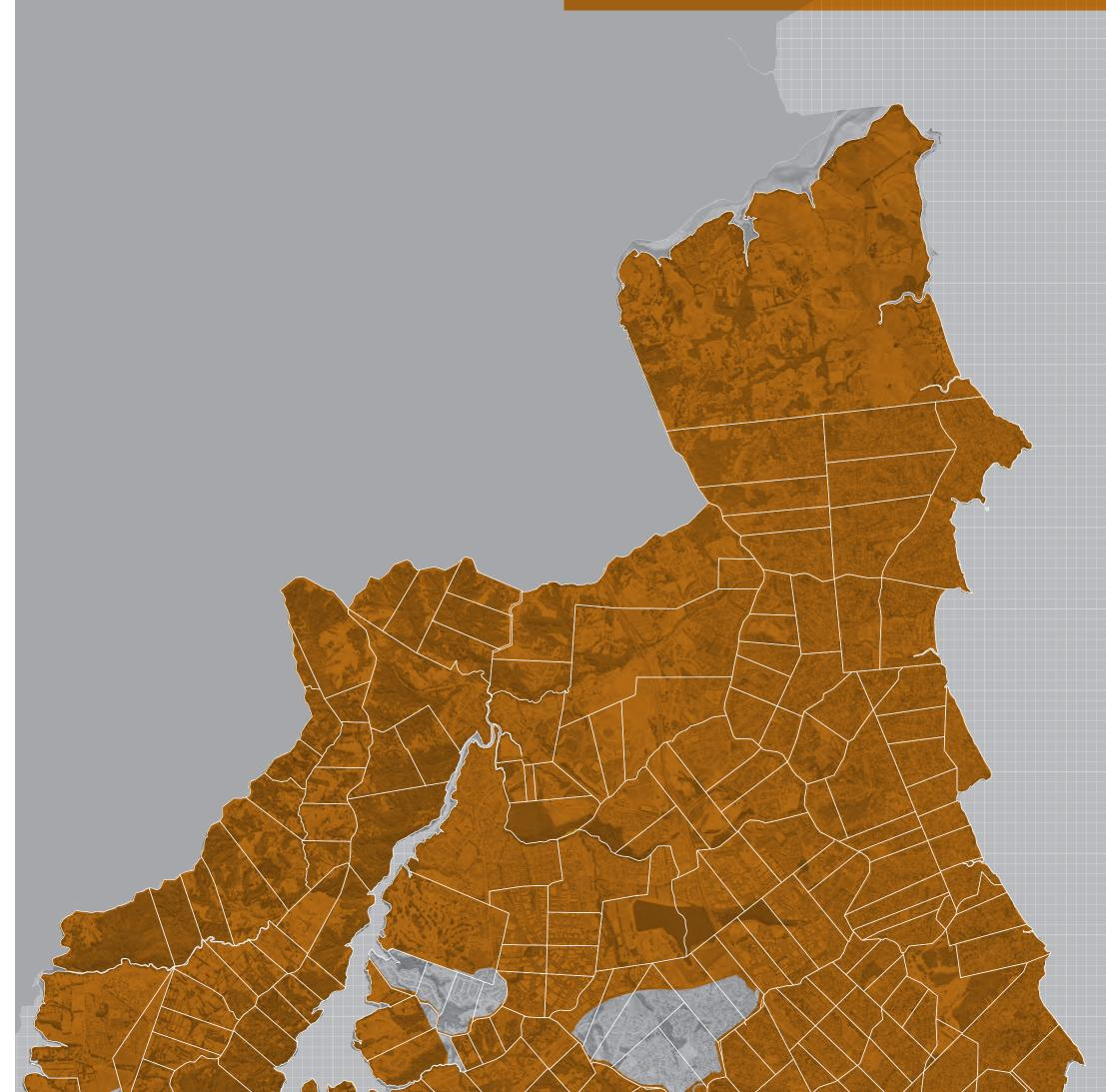


THEMATIC HERITAGE OVERVIEW AGRICULTURE/HORTICULTURE/UNDEVELOPED LAND/PUBLIC OPEN SPACE 1871-1918

CROWN ALLOTMENTS:

RECLAIMED LAND

THEMATIC HERITAGE OVERVIEW AGRICULTURE/HORTICULTURE/UNDEVELOPED LAND/PUBLIC OPEN SPACE 1840-1870





• 12

20

24

15 🔸

19

43

49

48

45

13

52

55

• 56

57

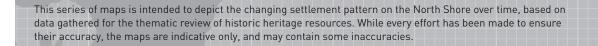
73

74

75 76

50. Northcote Tavern 51. AMC Meat Co. 1924-mid 1970s & Lake Road Optomotrist 52. Hauraki Corner shops 53. BP service station 54. Jutland Road shops 55. Eversleigh Road shops 56. Belmont shops 57. King Store shops 58. Old Lake Road dairy 59. Narrow Neck local shop 60. Fort TakapunaNaval Training Centre 61. Auckland Gas Co Gasworks till 1960 62. Vauxhall Road shops 63. Naval Base, north yard64. Victoria Superette65. Signal Station 66. Mount Cambria Quarry 68. Cheltenham Beach kiosk
69. Cheltenham Road dairy
70. Church Street shops
71. Calliope Road corner shops 72. Naval Base, South Yard 73. Devonport shops 75. Pentlands closed 197576. Ventnor Boarding House77. Police station 78. Masonic Hotel 79. King Edward Parade shops

- 80. Navy Wharf, Torpedo Bay
- 81. Boatbuilding 82. Greenhithe Village



82

THEMATIC HERITAGE OVERVIEW **BUSINESS & INDUSTRY** 1919-1959

- Camping ground
 Quarry
 Browns Bay local shops and businesses
- 4. Browns Bay Camping Ground

- The Albany Hotel
 Quarry
 Boat building
 Greenhithe Village
 Colonial Sugar Refinery Company (CSR)
 Colonial Sugar Company's Estate/watershed lands
- Colonial Sugar Company's Estate/watershed
 Highbury shops built between 1900-1930's
 Local shops
 Local shops
 Boatbuilding
 Calliope Road corner shops
 Naval base, south yard

- Navat base, south yard
 Navy Hospital, 1941
 Kauri Timber Company Yard
 Auckland Milk Company
 Devonport shops
 Ventnor Boarding House

- 22. Pentlands Private Hospital, 1926, maternity hospital from 1951 23. Pentlands Private Hospital, 1920-1925 24. Masonic Hotel 25. King Edward Parade shops 26. Navy Wharf, Torpedo Bay

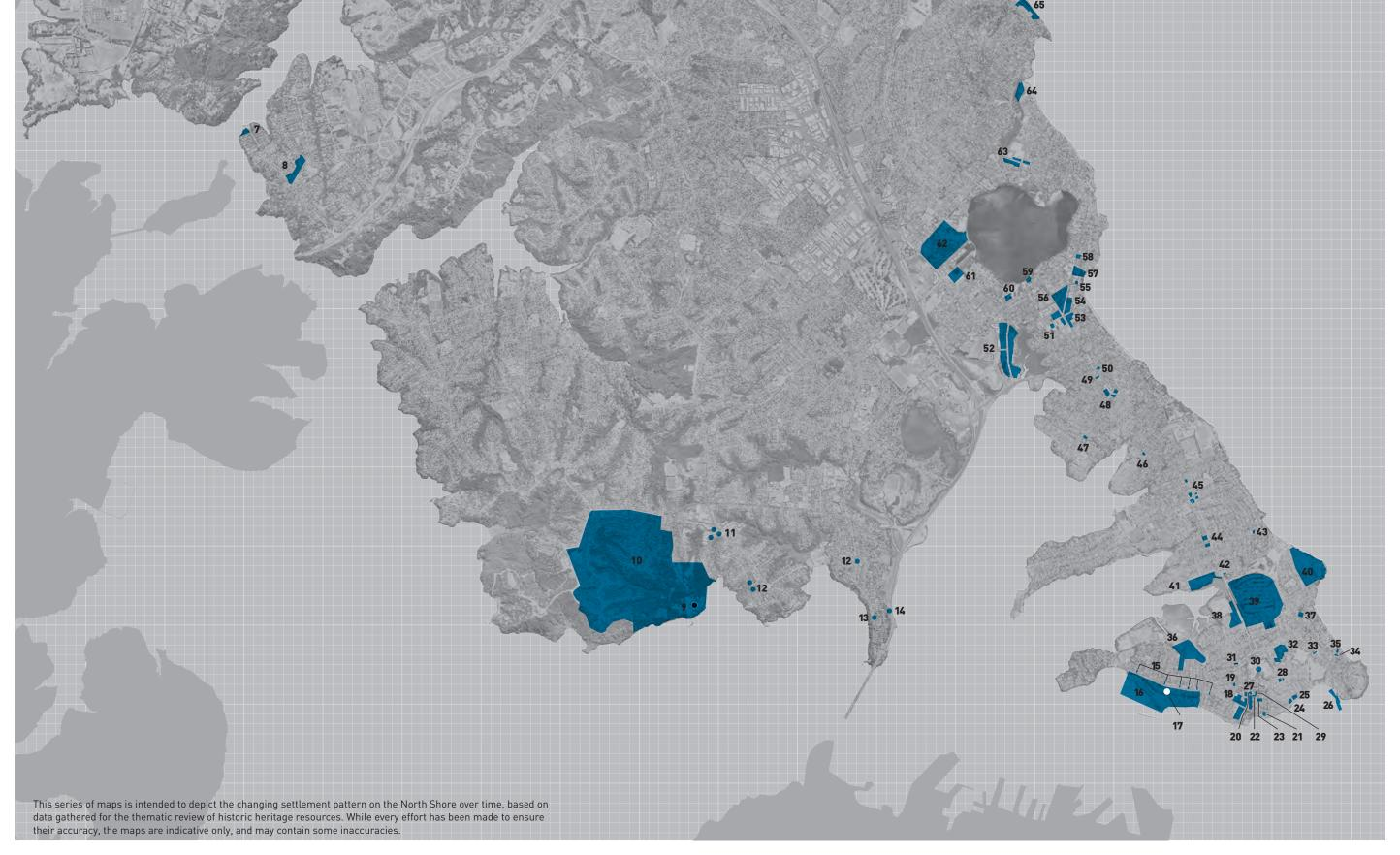
- 29. Police station
 30. Signal Station
 31. Hendersons Corner store
 32. Mount Cambria Quarry
- 33. Tainui Road dairy

- 33. Taihu Road dairy
 34. Cheltenham Road dairy
 35. Cheltenham Beach kiosk
 36. Naval base, north yard
 37. Vauxhall Road shops
 38. Auckland Gas Co. (gasworks/brickworks)
- 39. Takapuna Racecourse till 1934
- 40. Fort Takapuna
 41. Duders Brickworks
 42. Tiller & King Brickworks, managers house
 43. Old Lake Road dairy
 44. King's store shops

- 45. Bermont shops
 46. Eversleigh Road shops
 47. Jutland Road shops
 48. Hauraki Corner shops
 49. 385 Lake Road, optometrists
 50. AMC Meat Company, 1924-mid 1970's
 51. Nick's Timber Yard, 1926-1973
- Nick's fimber fara, 1920-1973
 Barry's Point industrial area, 1950's
 Takapuna Borough Council Office
 Takapuna shops
 Lake House Hotel
 Takapuna Tramways & Ferry Co. Ltd
 Mon Desir Hotel, 1910-1996

- Mon Desin Protet, 1710-1778
 Post office, 1914 and Automatic Telephone Exchange, 1920-22
 Pumphouse, 1905-1941
 Takapuna Fire Station, 1959
 Smails Quarry

- 62. North Shore Hospital
- 63. Milford shops
 64. Ye Old Pirate Shippe and Swimming Pool, 1928-1959
 65. Castor Bay Battery and Camp, 1941, J.F. Kennedy
- Memorial Park



THEMATIC HERITAGE OVERVIEW **BUSINESS & INDUSTRY** 1871-1918

CROWN ALLOTMENTS:

- The Bridge Inn
 Colonial Sugar Company's Estate/watershed lands
 Colonial Sugar Refining Co. commences operation,
- Eccal shops built between 1870-1718
 1878-79 Sulphur works at Sulphur Beach
 Calliope Road corner shops
 Naval base, south yard, 1890
 Calliope Dock, 1888

- Henry Niccot & Son Shipyard, 1004-1070
 Kauri Timber Company Yard, 1880's
 Kauri Timber Company Wharf, c1880's
 Esplanade Hotel, 1901
 Devonport shops
 Navy till 1890

- 15. Victoria Theatre
- 16. Police station

- 18. Ventnor Boarding House
 19. Duders Point Quarry, 1880's
 20. Masonic Hotel, 1866
- 21. King Edward Parade shops
- 22. Le Hequet Boatbuilders
- 22. Le ricquer Doublinders
 23. Navy Wharf, Torpedo Bay
 24. Fort Cautley 1875, North Head Barracks, 1885
 25. Mount Victoria Reservoir, 1893
 26. Church Street shops

- 27. Devonport Power Station, 1915-1922 28. Mount Cambria Quarry, 1883-1985
- 29. Hendersons corner store, c1910
 30. Tainui Road dairy
 31. Signal Station, 1842
 32. Cheltenham Road dairy

- 33. Cheltenham Beach kiosk, 1913

- 35. Takapuna Dairy Co., 1900-1928 36. Auckland Gas Co. (gasworks/brickworks), 1892-1960 37. Takapuna Racecourse, 1881-1934 38. Tiller & King Brickworks, 1852-1875

- 40. Fort Takapuna, 1885
 41. Tiller & King Brickworks, managers house
 42. King's store (parks store) shops, c1910
 43. Belmont shops
 44. George Duddings store, 1914, and post office
- 45. 385 Lake Road, optometrists
- 46. Takapuna shops
 47. Halls Corner, Robertson's general store, 1896
 48. Post office, c1880 and telephone bureau
- 49. Takapuna Tramways & Ferry Co. Ltd, tram barns 1911-1964
- 50. David Robertson's store and post office 51. Smails Quarry, c1905 52. Pumphouse, 1905 53. Lake Hotel, 1887-1910

- 54. Lake House Hotel, 1882-1996, now relocated

- 55. Mon Desir Hotel, 1910-1996 56. Post office, 1914 57. Milford post office, 1913, (part-time), approximate location 58. Sheriff's store

12 13 14

58 . 57

THEMATIC HERITAGE OVERVIEW **BUSINESS & INDUSTRY** 1840-1870

CROWN ALLOTMENTS:

- Post Office
 The Landing
 Schnapper Rock Gumdiggers Camp
 Cuthill Gumdiggers Camp

- Cuthill Gumdiggers Camp
 Callans Brickyards, Shoal Bay
 Callans first hotel 1859, replaced by existing Northcote Tavern
 Hammonds Brickworks, 1844-1850's
 Brick Bay
 Henry Niccol & Son Shipyard, 1864-1878
 Flagstaff Hotel, 1864
 Holmes Brothers Shipyard, 1863
 Navy Powder Magazine, 1841
 Masonic Hotel, 1866
 Simms & Brown Shipyard, 1864
 First post office & store, 1863
 George Beddoes Shipyard, 1858,

- 15. First post office & store, 1863
 16. George Beddoes Shipyard, 1858, Beddoes & Holmes Brothers, 1859
 17. Navy torpedo storage & wharf
 18. Signal Station, 1842
 19. Tiller & King Brickworks, 1852-1875
 20. Mister Beech & James Willet Brickworks, 1860's

•25

20.021

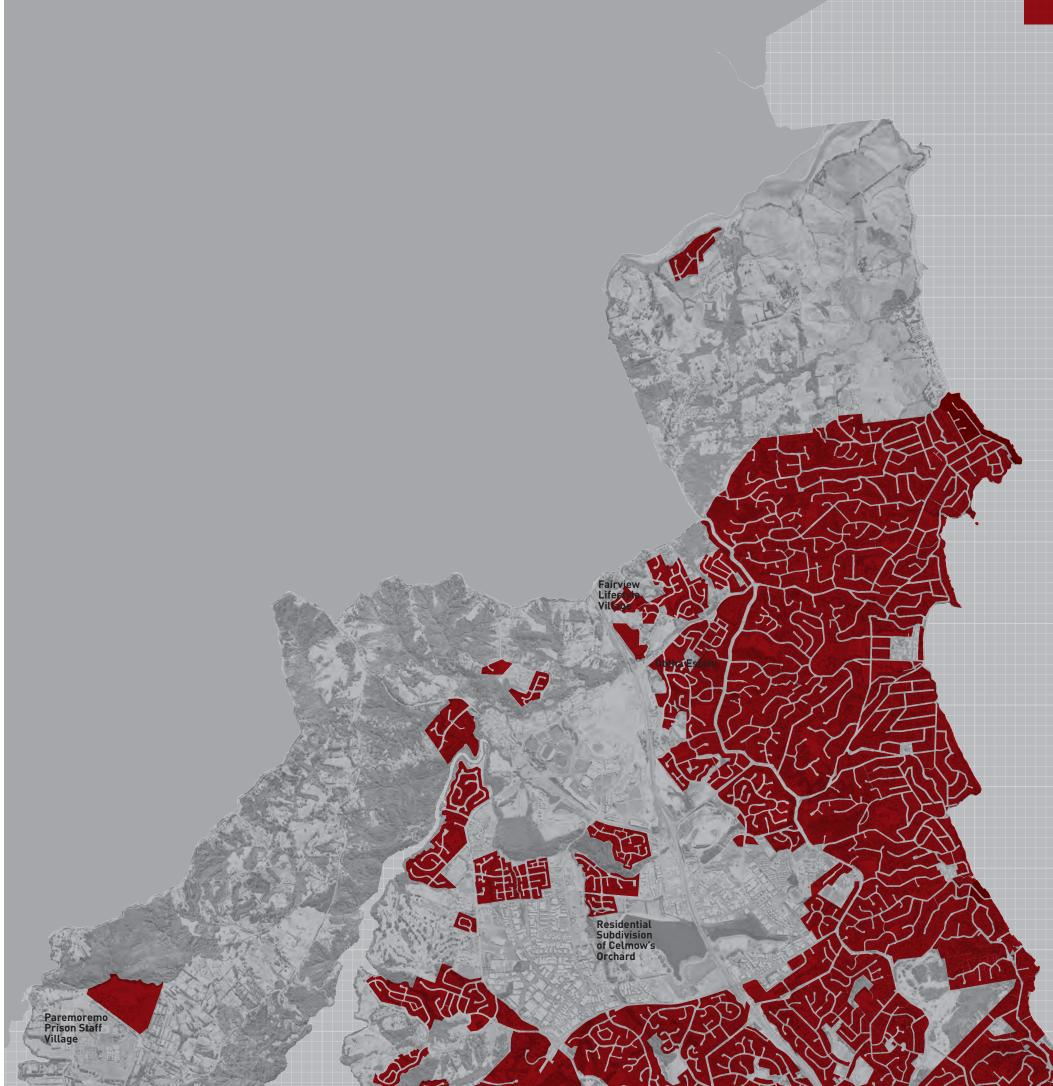
19.

13

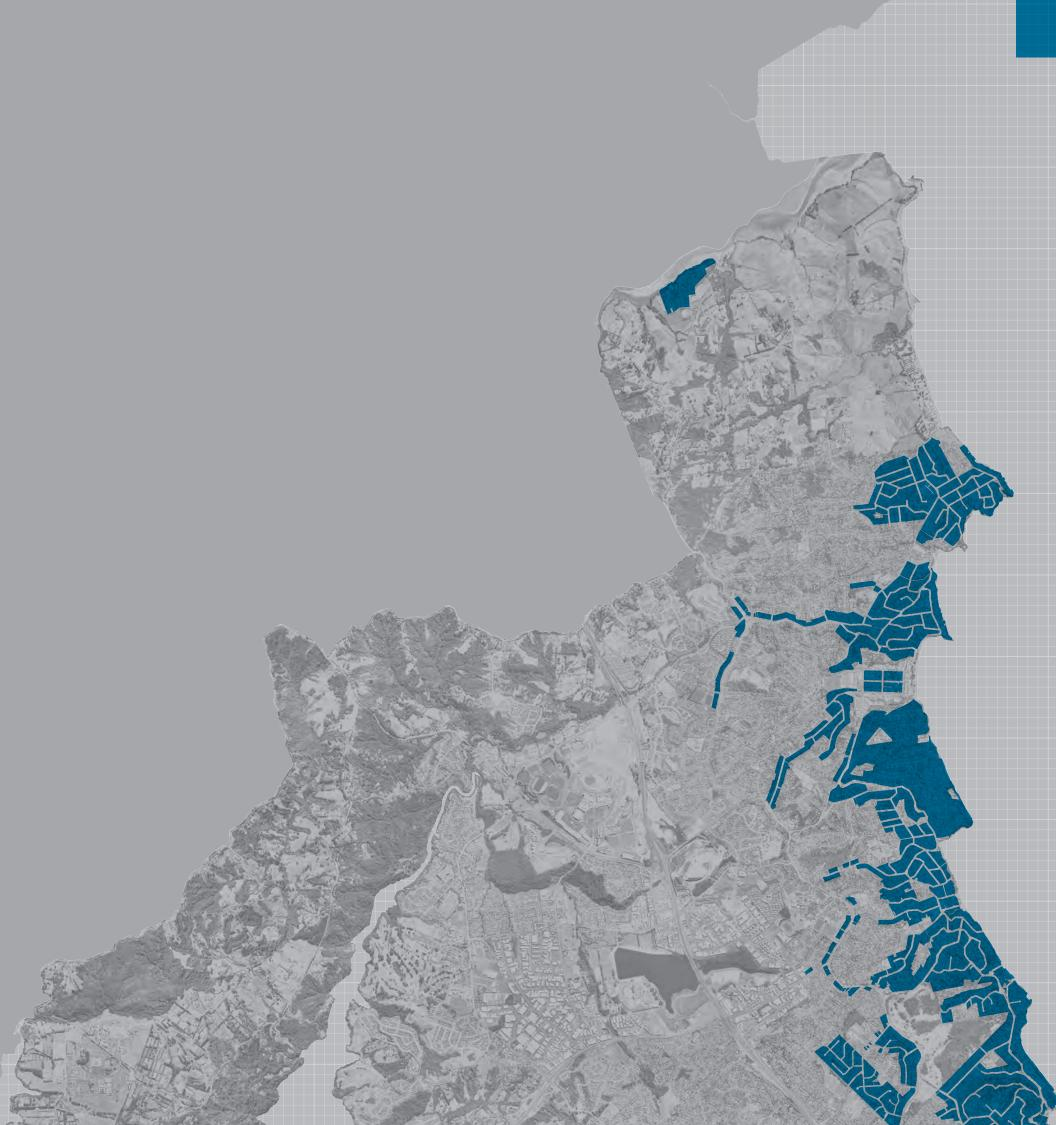
12 10 11

- Mister Beech & James Witter Brickworks, 1860's
 Andrew's Brickworks, 1859-1860's
 Barry's Hotel, 1858
 Menary's Brickworks, c1855
 David Robertson's General Store and Post Office
 Copland's Inn, 1867, (approximate location)

THEMATIC HERITAGE OVERVIEW RESIDENTIAL 1960 - PRESENT







EL.

THEMATIC HERITAGE OVERVIEW RESIDENTIAL 1871-1918

CROWN ALLOTMENTS:

- Propriet Estate, 1907, M2 Map No 4250
 Milford View Estate, 1911, only 3.5 minutes walk from trams, NZ Map 2452
 Beaconsfield 1869, NZ Map No 4185
 Hurstmere Estate, 1886, NZ Map No 4142

- 5. Lake View Estate, 1916, NZ Map No 6993
 - 6. 9 Beautiful villa sites, 1888, NZ Map No 4333
 - F Beautifut vitta sites, 1863, NZ Map No 4333
 Takapuna Villa Sites, 1863, NZ Map No 4496-16
 Takapuna Village, 1865, NZ Map No 4496-17
 Lakelands, 1910
 Cliftonville, c1910, NZ Map No 4363
 Lake Town, 1865, NZ Map No 4496-14

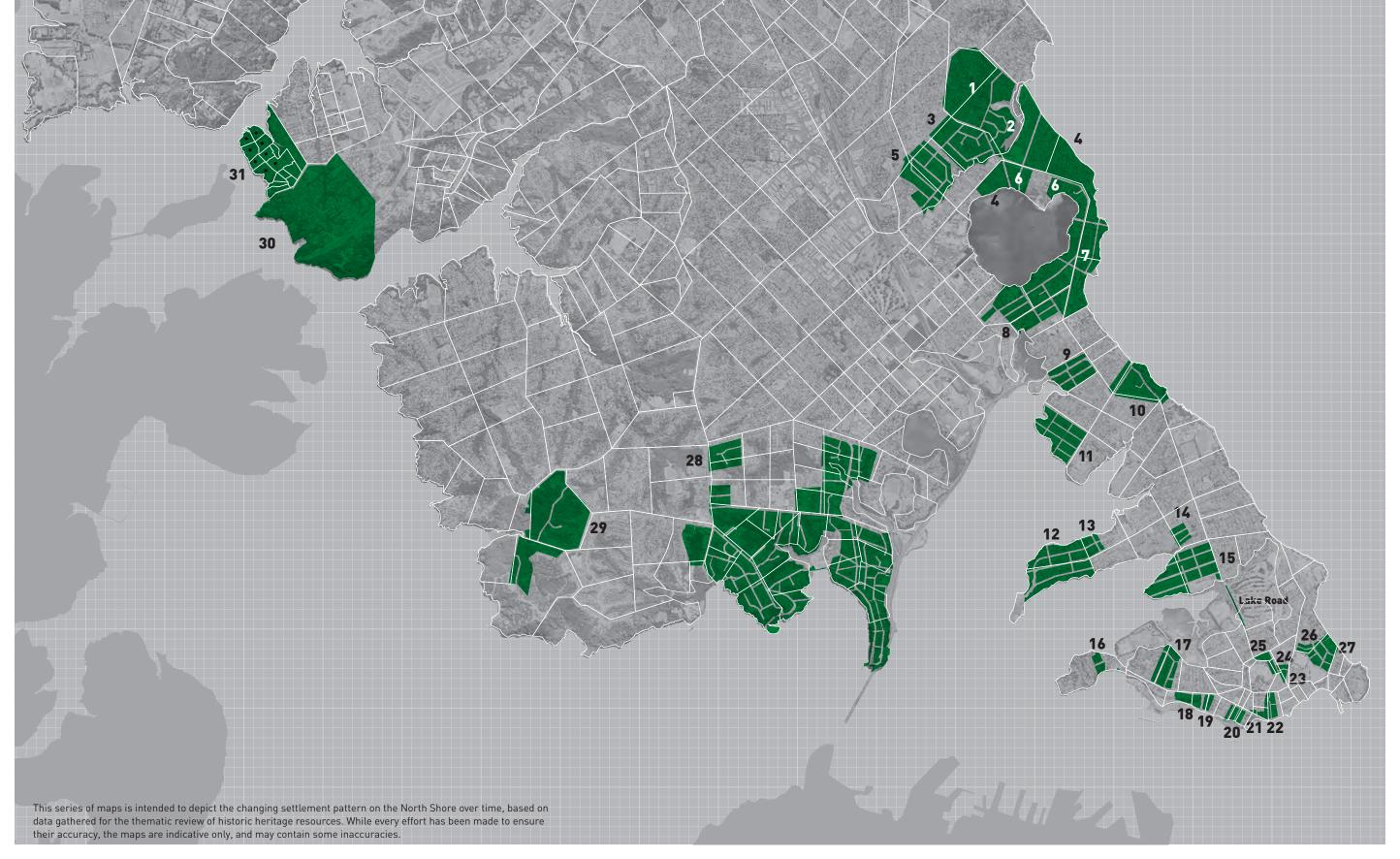
 - 12. Town of Bayswater, 1910, DP 4787
 - Hown of Bayswater, 1716, Di 4767
 Bellvue, O'Neill's Point, 1865, NZ Map No 4496-13
 Belmont Villa sites, 1885, NZ Map No 4541
 Victoria Park, 1882, NZ Map No 4554
 Stanley Point and Sunnyside, 1889,

 - NZ Map No 4234
 - NZ Map No 4556 18. Devonport West, 1865, NZ Map No 4496-1 19. Calliope Dock Estate, 1884, NZ Map No 4223 20. North Fleet, 1865, NZ Map No 4496-2,

 - NZ Map No 4496-3 22. Plan of Devonport North, 1864, subdivision of Mays St, NZ Map No 4496-4
 - 23. North Cheltenham, 1865, NZ Map No 4496-6 24. Cheltenham, 1864, NZ Map No 4496-7

 - 25. Rosebank Estate, 1885, NZ Map No 4496-8
 - 26. Cheltenham, 1882, NZ Map No 4259 27. Cheltenham, 1866, 65 building allotments, NZ Map No 4496-10
 - 28. Birkenhead 130 villa sites advertised for
 - auction, June 1863, NZ Map 4132 ACC 29. Balmain, 1865 NZ Map 4496-19

 - 30. Small Villa sites referred to as 'Township of Lisburn'
 31. Cotton Subdivisions, 1909



THEMATIC HERITAGE OVERVIEW RESIDENTIAL 1840-1870

CROWN ALLOTMENTS:

Small villa sites referred to as Township of Lisburn'
 Balmain, 1865 NZ Map 4496-19
 Birkenhead 130 villa sites advertised for auction, June 1863, NZ Map 4132 ACC
 Subdivision of Clarence St area, NZ Map

- No 4184 AC

- No 4184 AC
 5. Beaconsfield, 1869, NZ Map No 4185
 6. Takapuna Village, 1865, NZ Map No 4496-17
 7. Takapuna Villa Sites, 1863, NZ Map No 4496-16
 8. Lake Town, 1865, NZ Map No 4496-14
 9. Bellvue, O'Neill's Point, 1865, NZ Map No 4496-13
 10. Devonport West, 1865, NZ Map No 4496-1
 11. North Fleet, 1865, NZ Map No 4496-2, Holmes Brothers
 12. Plan of Devonport North, 1864, subdivision of Mays St, NZ Map No 4496-4
 13. Cheltenham, 1864, NZ Map No 4496-7
 14. North Cheltenham, 1865, NZ Map No 4496-6
 15. Cheltenham, 1866, 65 building allotments,

12

11

15. Cheltenham, 1866, 65 building allotments, NZ Map No 4496-10

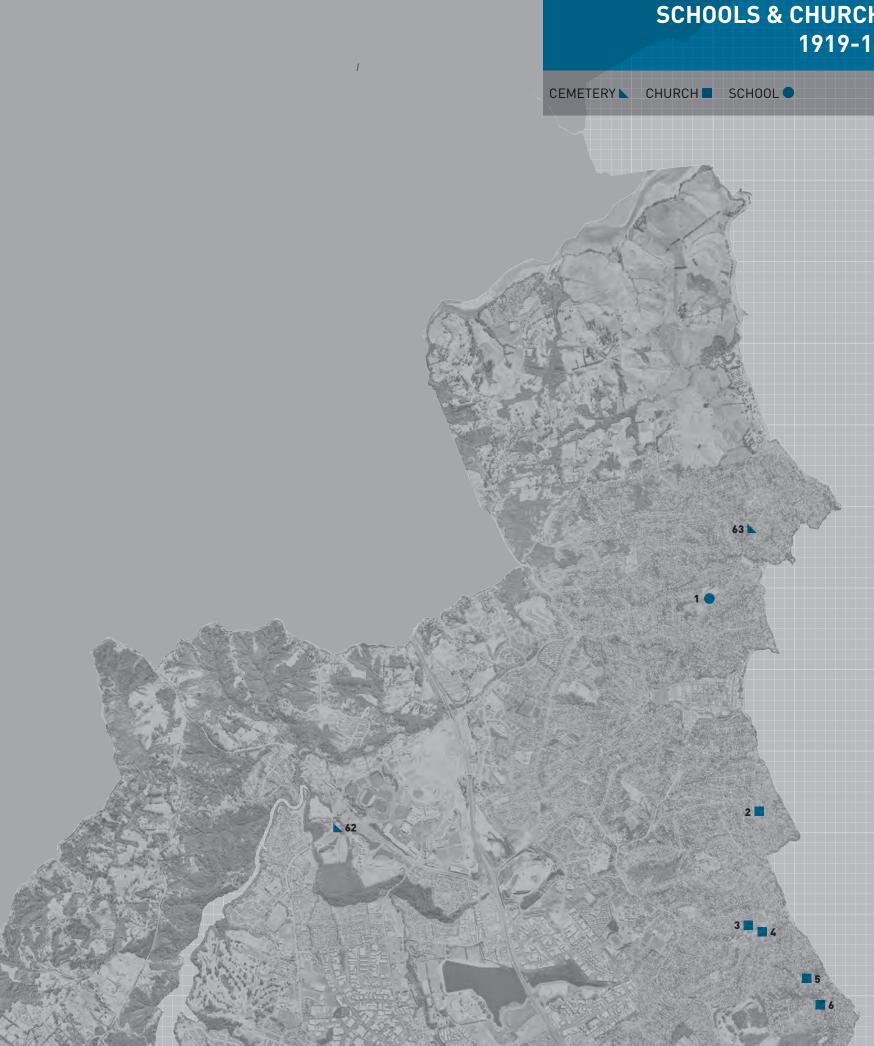
This series of maps is intended to depixtthe approximgetee the tributipative freatuate North Shore over time, based on datausets aced sort heavort method to ensure a source active the s their accuracy, the maps are indicative only, and may contain some inaccuracies.

THEMATIC HERITAGE OVERVIEW SCHOOLS & CHURCHES 1960 - PRESENT

CEMETERY► CHURCH■ SCHOOL●

1

THEMATIC HERITAGE OVERVIEW **SCHOOLS & CHURCHES** 1919-1959



1. Torbay School

- Aurray's Bay Church
 Mairangi Bay Presbyterian Church
 Mairangi Bay Church of Christ
 St Johns Anglican Church, c1920
 All Hallows Methodist Church, 1951
- 7. Campbells Bay Primary School, 1925

- Campbell's Day Frinally School, 1723
 Castor Bay Presbyterian Church, c1920
 Forrest Hill Presbyterian Church
 Westlake Co-educational High School, 1957
 St Vincent de Paul Catholic Church, 1949
- 12. St Pauls by the Sea Anglican Church, 1954
- 13. Milford Baptist Church, 1914

- 14. Carmel College, 1957
 15. St Peter's Anglican Church, 1959
 16. St Joseph's Catholic Church
 17. Takapuna Primary School, 1900
 10. Church

- 18. St Georges Presbyterian Church, 1902
- St Peter's Anglican Church, 1917-1957
 Takapuna Methodist Church, 1883 New church, 1959

- 21. Takapuna Bible Chapel, Christian Bretheran, c1930
- 22. Wilson Home, 1937
- 23. Takapuna Grammer School, 1927

- 23. Takapuna Oranimer School, 1727
 24. Belmont Intermediate School, 1957
 25. Hauraki Primary School, 1954
 26. St Margaret's Presbyterian Church, 1910
 27. O'Neills Point Cemetery, 1890 present day
 28. St Michael's & All Angels Anglican, 1910

- 30. Vauxhall School, 1920
 31. St Leo's Catholic School, 1896
 32. Christian Revival Crusade Church, 1940-1952
 33. Mount Victoria Cemetery
 34. St Frances de Sales Catholic Church, 1918
- 35. St Paul's Presbyterian, 1917
- 36. Salvation Army, 1909-1999
 37. Stanley Bay Primary School, 1909
 38. St Augustines Church, 1924
 39. Devonport Primary School

- 40. Presbyterian Church, 1866-1978
- 41. Cheltenham Collegiate School
- Great School Schol School School School School School School School School Schoo
- 44. St Andrew's Presbyterian Church
- 45. All Saints Anglican Church
- 46. St John the Baptist Church

- 47. Northcote Primary School48. St Aidan's Presbyterian Church49. St Mary's Catholic Church, Convent & School
- 50. Northcote College 51. Zion Hill Methodist Church
- 52. Birkenhead Primary School

- 53. Roman Catholic Cemetery
 54. Hato Petera College
 55. Birkenhead Cemetery
 56. Birkdale Primary School
- 58. Glenfield Mission Hall
- 59. Glenfield Primary School
 60. St Michael's Church
 61. Greenhithe School
 62. Albany Cemetery
 63. Comparison of the school

- 63. Pioneer Cemetery

7

9

10

54

43

59

58

55

53

51 52

44

45

8

12 13

15

20

SIM 22

21

22

23 24

26

28

37

29

30

18 17 **1**8

14

16

This series of maps is intended to depict the changing settlement pattern on the North Shore over time, based on data gathered for the thematic review of historic heritage resources. While every effort has been made to ensure their accuracy, the maps are indicative only, and may contain some inaccuracies.

61

57

56 🔵

60

THEMATIC HERITAGE OVERVIEW **SCHOOLS & CHURCHES** 1871-1918

-1

3

4



- St Mary's by the Sea
 Pioneer Cemetery
 Single Roomed School
 Browns Bay School
 Albany School

- 6. Albany Cemetery 7. Mayfield/Glenfield School
- Mayneur/Sternieu School
 Glenfield Mission Hall
 Birkdale Methodist Church
 Birkdale Primary School
 Birkenhead Cemetery
 Roman Catholic Cemetery

- 14. Northcote School established15. St Aidan's Presbyterian Church16. Gladstone Hall converted to St Mary's Church
- 18. Northcote Methodist Church
- 19. St Peter's Anglican Church

- 20. All Saint's Church
 21. St Andrews's Presbyterian Church
 22. Milford Baptist Church, 1914
 23. Lake School, 1879
- 24. St Joseph's Catholic Church, 1894

- 26. Takapuna School, 1900
 27. St Georges Presbyterian Church, 1902
 28. St Peter's Anglican Church, 1917
 29. Takapuna Methodist Church, 1883
- 30. St Margaret's Presbyterian, 1910
- St. Orvents Form Cernetery, 1870 present da
 St. Michael's & All Angels Anglican, 1910
 Stanley Bay Primary School , 1909
 St Leo's Catholic School, 1896
 Castlereagh' Cheltenham College for girls, 1903-1919

- Mount Victoria Centerry
 St Frances de Sales Catholic Church, 1918
 St Paul's Presbyterian, 1917
 Salvation Army, 1909-1999
 Presbyterian Church, 1866-1978
 Cheltenham Collegiate School

- 42. Devonport District School
 43. Holy Trinity Anglican
 44. Miss Matthews Ladies College, 1902-1909



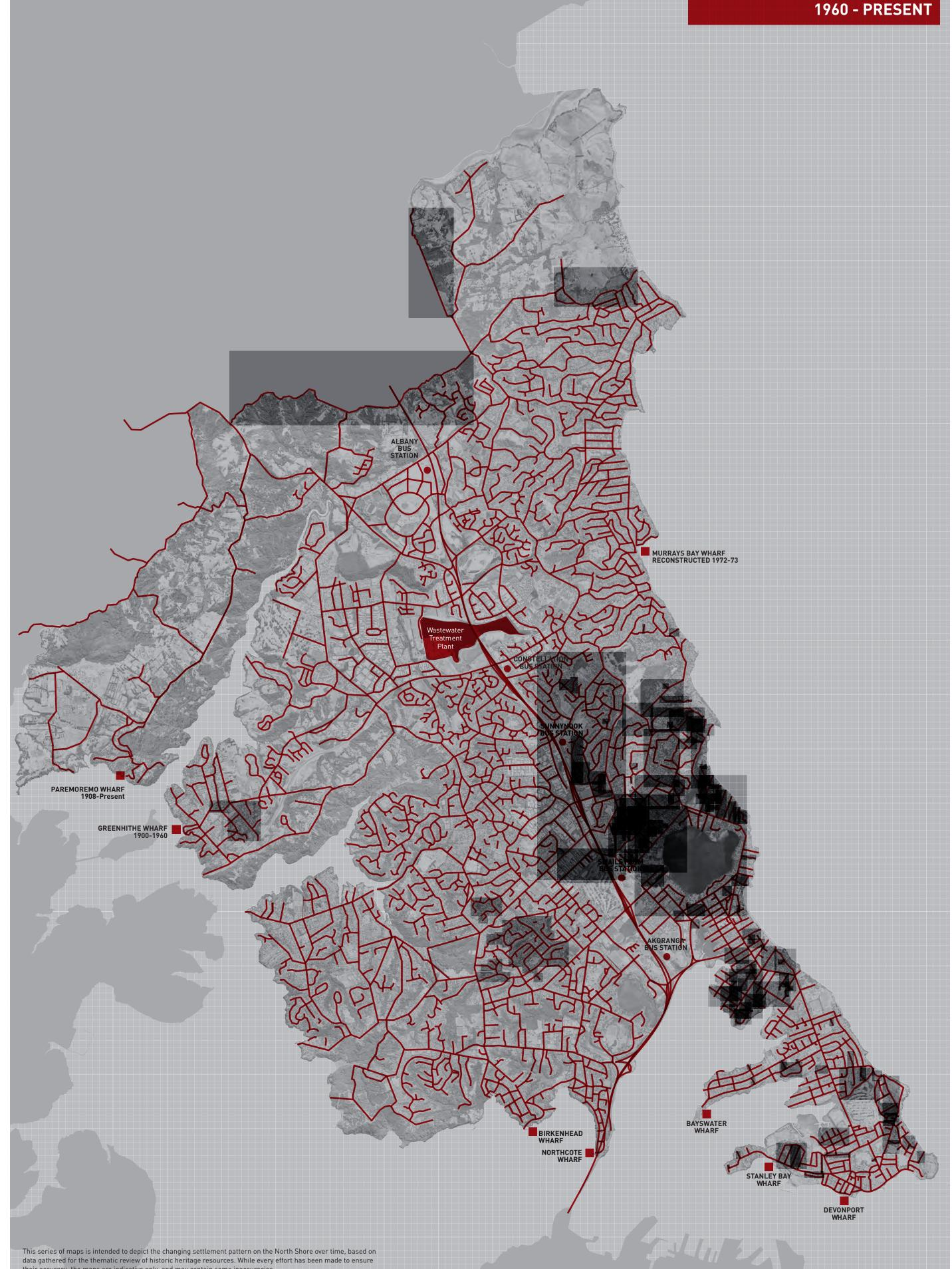
THEMATIC HERITAGE OVERVIEW **SCHOOLS & CHURCHES** 1840-1870

CROWN ALLOTMENTS:

CEMETERY CHURCH SCHOOL

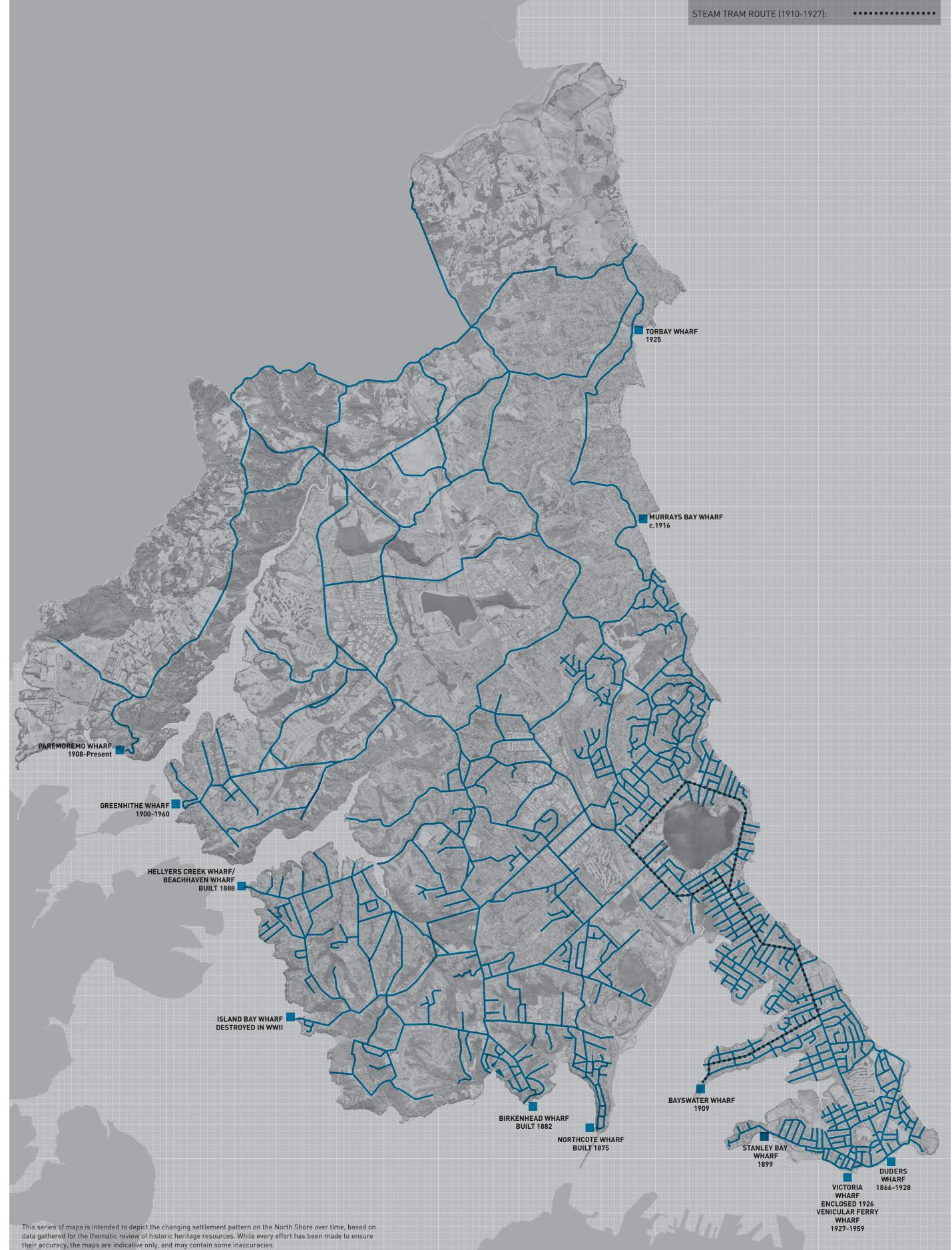
Nondenomiational Church & School, 1850
 St Mary's Roman Catholic School (Shoal Bay School), 1849
 St John the Baptist Church, 1860
 Private school behind the Brassey home
 Mt Victoria Cemetery, 1850-1890
 Presbyterian Church, 1866-1978
 Methodist Chapel, 1865-67 then Devonport District School, 1870
 Holy Trinity Anglican Church & School, 1855

THEMATIC HERITAGE OVERVIEW TRANSPORT/INFRASTRUCTURE **1960 - PRESENT**



their accuracy, the maps are indicative only, and may contain some inaccuracies.

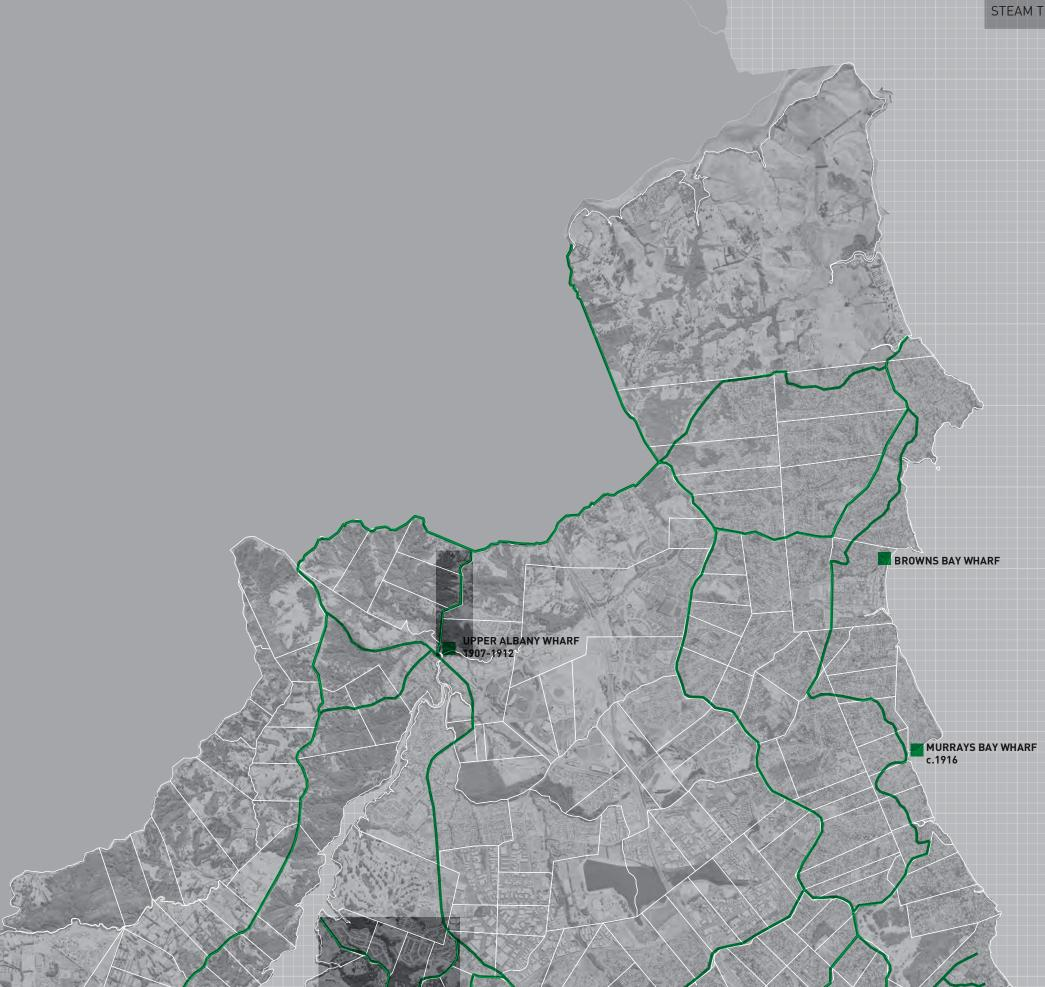
THEMATIC HERITAGE OVERVIEW TRANSPORT/INFRASTRUCTURE 1919-1959



THEMATIC HERITAGE OVERVIEW TRANSPORT/INFRASTRUCTURE 1871-1918

......

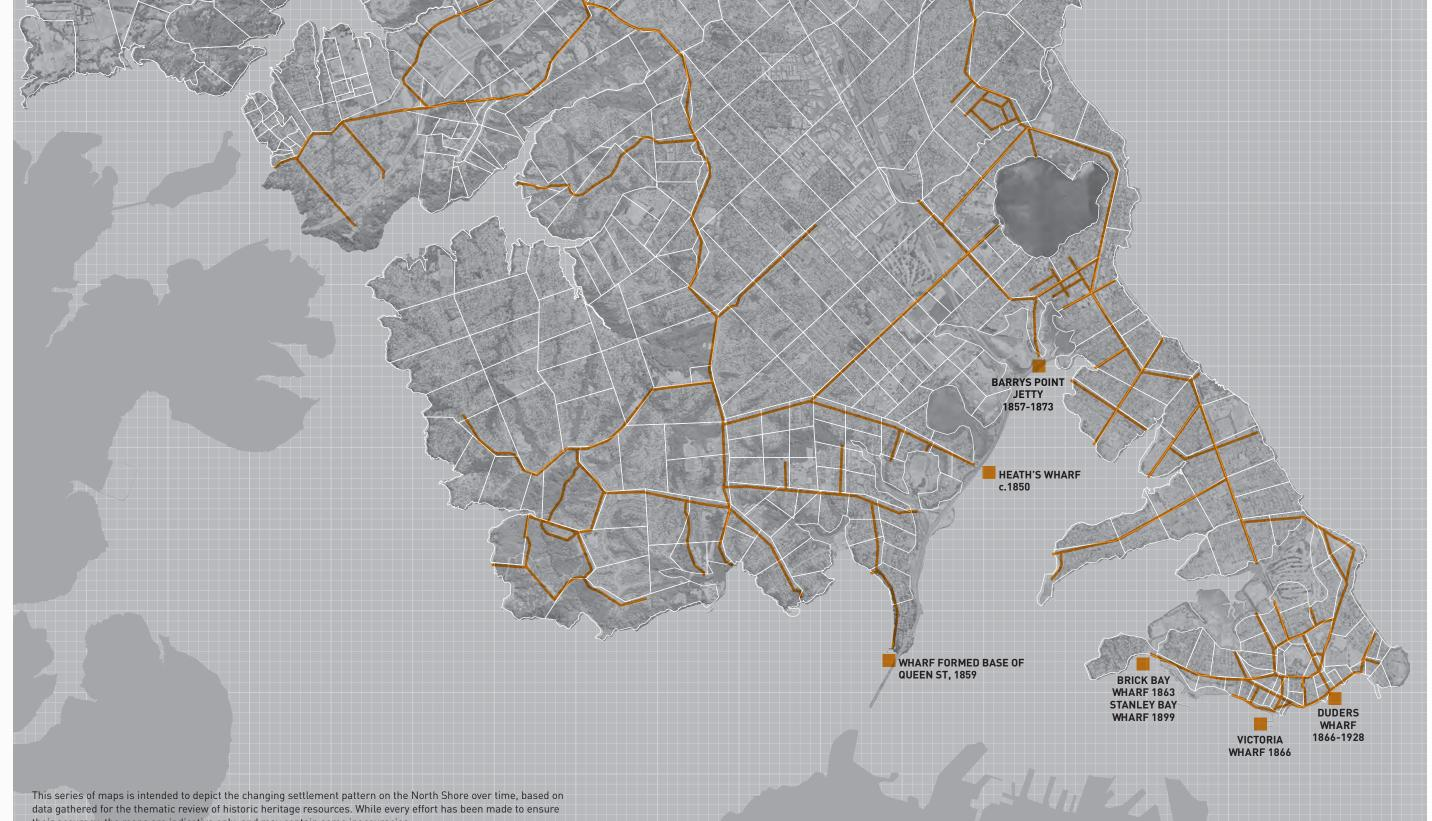
CROWN ALLOTMENTS: STEAM TRAM ROUTE (1910-1927):





THEMATIC HERITAGE OVERVIEW TRANSPORT/INFRASTRUCTURE 1840-1870

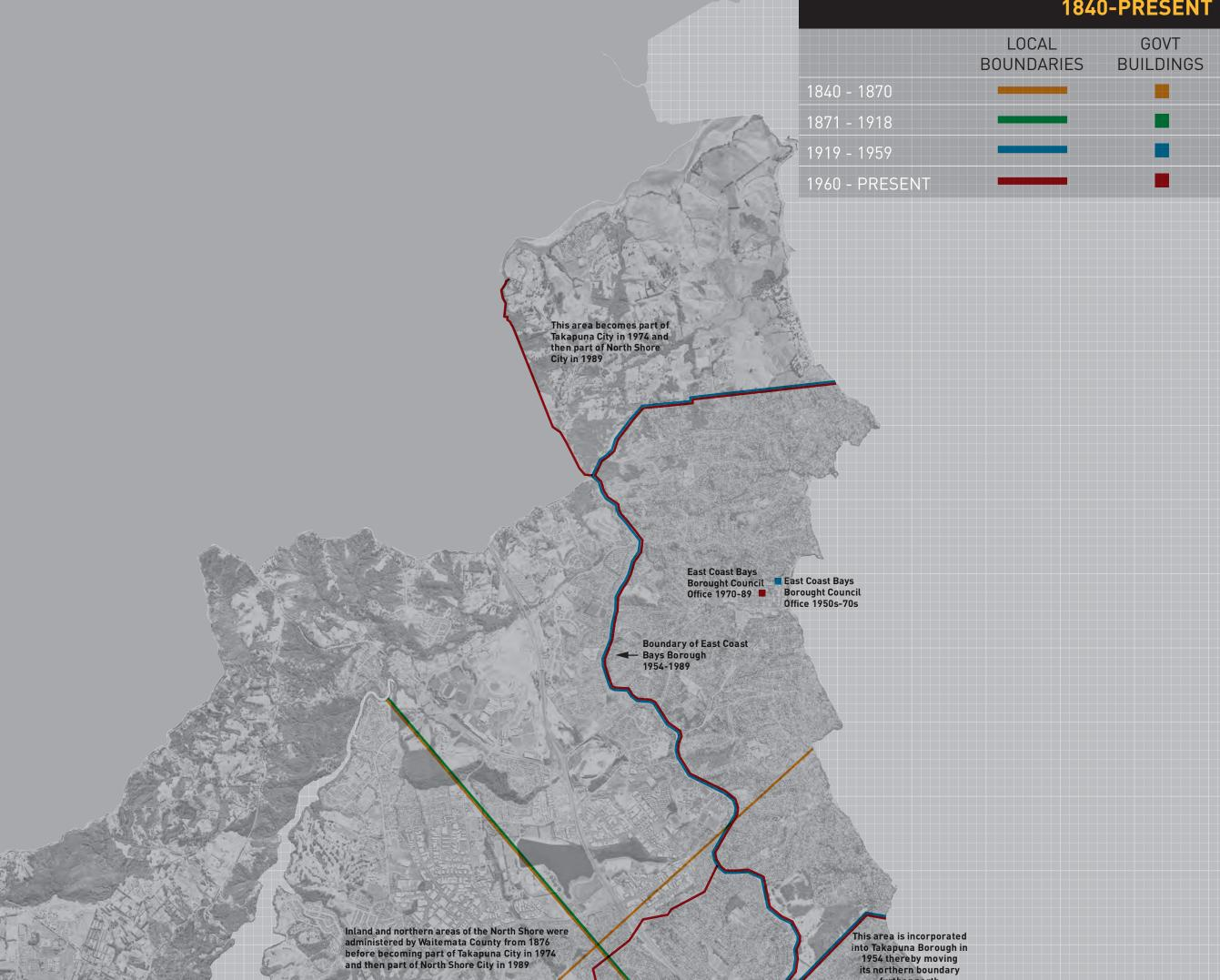
CROWN ALLOTMENTS:



WHARF 1858

their accuracy, the maps are indicative only, and may contain some inaccuracies.

THEMATIC HERITAGE OVERVIEW BOUNDARIES/GOVERNMENT BUILDINGS 1840-PRESENT



Approximate Boundary of North Shore (to West) and Lake (to East) Highway Districts 1860s-1889

Glenfield County Town 1961-1974. In 1974 it is incorporated in the new extended Takapuna City which then becomes North Shore City in 1989 Northern Boundary of Takapuna Borough 1913-1954

further north

Takapuna Borough/City and North Shore City Council Buildings 1915-2010, now Auckland Council

Birkenhead Borough 1882-1989 (Birkenhead City from 1978). Also appears to be the Boundary of the earlier Birkenhead Highway District formed in 1884 Site of Birkenhead Borough/City Council Offices 1906-1989 Northcote Borough Council Office from 1967

Northcote Borough 1908-1989. These boundaries were probably the boundarties of the Stokes Point Highway District 1877 and Northcote Highway District 1884-1899

Northcote Borough Council Office from 1912-1967

This 1912 Devonport Borough Boundary remains until Devonport Borough is incorporated Into North Shore City Council in 1989

Flagstaff Highway District Boundary (later Devonport Borough Boundary 1866-1912)

> Devonport Borough Council Office 1887-1940

Devonport Borough Council Office 1940-1989