

Memo

Date 03/10/2019

To: Phill Reid, Auckland-wide Manager

From: Alison Pye - Planner

Subject: Plan Modification: Clause 20A Amendment to Designation 9376 of the Auckland Unitary Plan (AUP) Operative in part (15 November 2016).

Delegated authority to T4 manager through Schedule 2A of the Auckland Council Combined Chief Executives Delegation Register (Updated June 2019).

This plan modification requires decision-making pursuant to clause 20A of the First Schedule to the Resource Management Act 1991, as corrections are required to the Auckland Unitary Plan (Operative in Part).

Rule or Section of Unitary Plan	Designation 9376			
	9376	Water supply purposes – pipelines and associated infrastructure	From 114 Scenic Drive, Titirangi to Albany Reservoir, Corinthian Drive, Albany	
Subject Site (if applicable)	3, 5, 9, 11 and 13 The Close, Greenhithe.			
Legal Description (if applicable)	Lots 1-5 DP155739 and lot 7 DP155739.			
Nature of change	 Correction to the designations overlay in Council Geomaps. Specifically, a correction to the boundaries of Designation 9376. The proposed correction will alter the designation boundary to exclude several properties (3, 5, 9, 11 and 13 The Close, Greenhithe). Discussion Following approval of Designation 9376, Watercare transferred detailed information (shapefiles) to Auckland Council. The shapefiles erroneously included properties inside the designation area that were not provided for in the approved designation documentation. Watercare recently become aware of the error and seeks that the designation boundary is amended to exclude the properties. 			
Effect of change	The designation boundary amended will correctly reflect the boundary detailed in the approved designation documents.			
Changes required to be made	Amend Geomaps designation layer – to alter the boundary of designation 9376 as shown in Attachment 1.			

Prepared by:	
Alison Pye – Planner	Peter Vari – Team Leader
Signature:	Signature:
An P 3/10/19	PV avi 3/10/19
	5/10/19
Phill Reid – Manager Auckland-wide Signature:	
Phill Reid	
Bars	

Attachment 1

Proposed boundary adjustment to designation 9376 to exclude Lots 1-5 DP155739 and lot 7 DP155739. The revised designation boundary configuration is shown in Fig 2.

Fig 1. Designation boundary (existing)

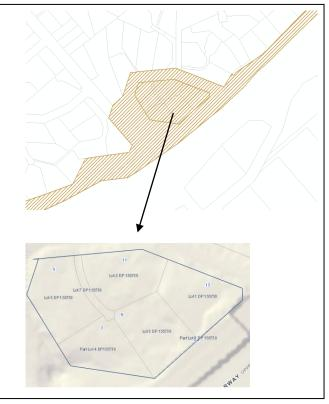
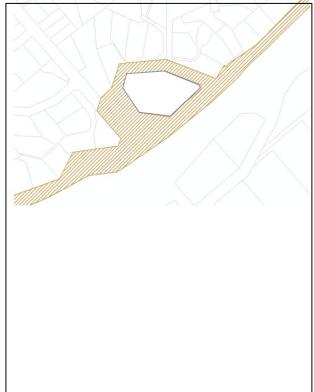
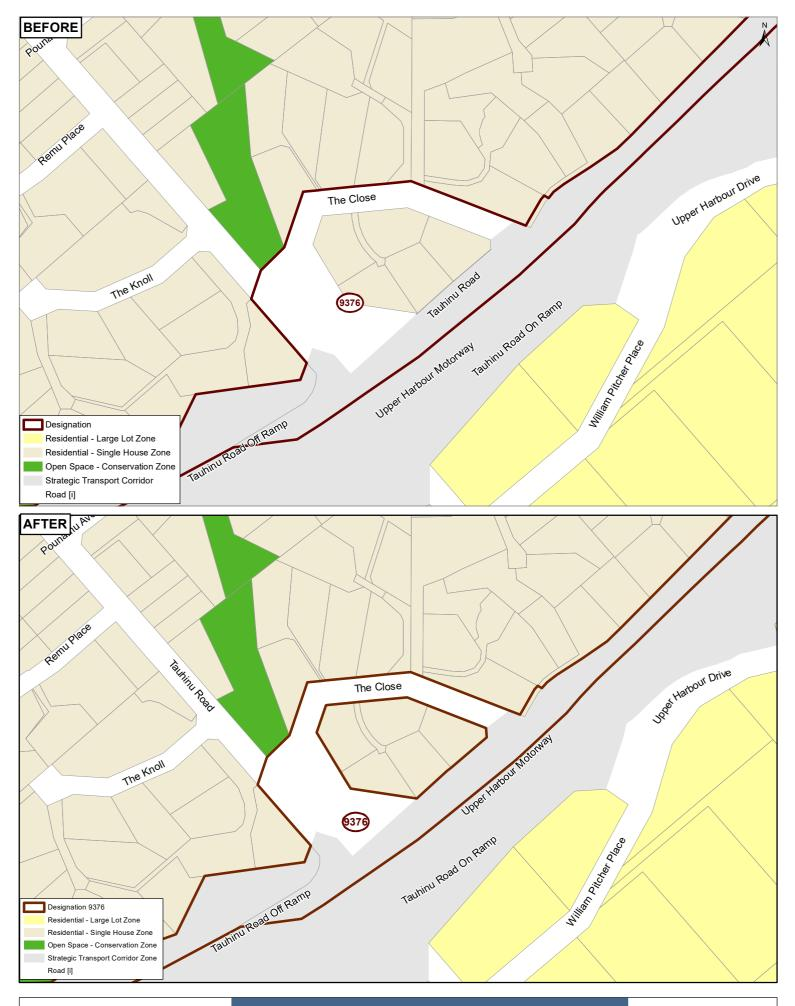


Fig 2. Designation boundary (proposed)





0 20 40 80 Metres

Whilst due care has been taken, Auckland Council gives no warranty as to the accuracy and completeness of any information on this map/plan and accepts no liability for any error, omission or use of the information. Date: 8/10/2019 Amended Designation 9376 (North Harbour No.2 Watermain)



Plans and Places