### UNITARY PLAN UPDATE REQUEST MEMORANDUM

- TO Marc Dendale
- **FROM** Nicholas Lau
- DATE 7 January 2019

### SUBJECT Partial removal of Designation 6303 Avondale Southdown Railway Line in the Auckland Unitary Plan(AUP) Operative in part (15 November 2016)

This memorandum requests an update to Auckland Unitary Plan Operative in part

	to confirm a partial removal of a designation under
Section 182 of the RMA	
Chapter	Chapter K Designations
Section	Schedules and Designations – Kiwi Rail Holdings Limited
Designation only	
Designation # 6303	Avondale Southdown Railway Line
Locations:	From Soljak Place, Mount Albert to Bond Place, Onehunga
Lapse Date	31 August 2029
Purpose	To develop, operate and maintain railways, railway lines, railway infrastructure, and railway premises as defined in the Railways Act 2005
Changes to text (shown in underline and strikethrough)	No changes to text
Changes to diagrams	No changes to diagrams
Changes to spatial data	Remove extent of designation from the land identified in <b>Attachment 1</b> .
Attachments	Attachment 1: Map showing partial removal of Designaiton 6303

Prepared by:

Nicholas Lau Principal Planner

# Text entered by:

NA

Signature:

Maps prepared by:

Shelley Glassey Lead Geospatial Analyst Aucklandwide

Signature:

Reviewed by:

Nicholas Lau Principal Planner

Signature:



Marc Dendale Acting Manager

Signature:

Al de

# PARTIAL REMOVAL OF A DESIGNATION UNDER SECTION 182 OF THE RESOURCE MANAGEMENT ACT 1991



To: Marc Dendale – Team Leader, Planning Central/South

From: Nicholas Lau, Principal Planner

Date: 20 December 2018

### Subject:

Partial removal of Designation 6303 Avondale Southdown Railway Line in the Auckland Unitary Plan (Operative in Part)

### Summary

Auckland Council has received a request from KiwiRail Holdings Limited under section 182 of the Resource Management Act 1991 (**RMA**), dated 13 November 2018, to remove in part Designation 6303 Avondale Southdown Railway Line in the Auckland Unitary Plan (Operative in Part) (**AUP**).

A section 182(1) request is required to uplift the existing designation in part from land which has been deemed surplus by the New Zealand Transport Agency.

Auckland Council, as the territorial authority, is required to amend its district plan, without using the process in Schedule 1, as soon as reasonably practicable after receiving a Section 182 request unless it considers that the effect of the removal of part of the designation on the remaining designation is more than minor.

It is recommended that the partial removal be confirmed.

## Recommendation

- 1. That the section 182 request from the New Zealand Transport Agency for the partial removal of Designation 6303 Avondale Southdown Railway Line in the Auckland Unitary Plan be **confirmed** for the following reasons:
  - Part of Designation 6303 is not required for the associated rail project, and is not required for the ongoing operation of the existing rail network; and
  - The partial removal of Designation 6303 on the operation of the remainder of the designation is less than minor.
- 2. That Designation 6303 Avondale Southdown Railway Line be partially removed, as soon as reasonably practicable, in the Designation overlay in the Auckland Unitary Plan.

# **1.0 DESCRIPTION**

# 1.1 References

Designation number:	Designation 6303 Avondale Southdown Railway Line
Lodgement date:	13 November 2018
Requiring authority:	KiwiRail Holdings Limited
Reporting officer:	Nicholas Lau
Site address:	76 May Road, Mt Roskill 76A May Road, Mt Roskill 78 May Road, Mt Roskill 80 May Road, Mt Roskill
UP Zoning:	Residential – Single House Strategic Transport Corridor

# 2.0 BACKGROUND

## 2.1 Details of designation

Designation 6303 applies to land designated for a rail corridor which is approximately 12km long and extends from New North Road, where the designation joins the western line, through to Alfred Street, Onehunga, where the designation joins the Onehunga Branch line.

From New North Road, Designation 6303 adjoins State Highway 20 until it reaches Hillsborough Road. It then diverges north-east for a short distance across Mt Roskill, before veering southeast into Onehunga and terminating at the Southdown Freight Terminal, with the designated land in Mt Roskill and Onehunga generally encompassing a mix of residential and commercially zoned sites.

Part of Designation 6303, adjoining the intersection between May Road and State Highway 20, is not required for either the associated rail project, or the ongoing operation of the existing rail network.

### 2.2 Land affected by removal

The extent of the designation in the AUP and proposed partial removal is shown below.

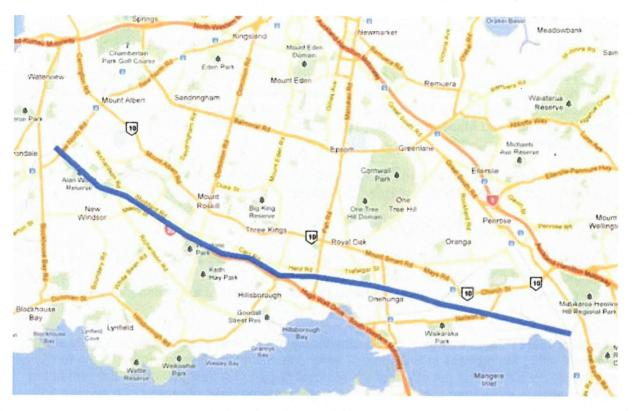




Figure 2: Zoning map showing designation and extent of partial removal (highlighted red)



KiwiRail has provided a site plan showing the extent of the designation which is to be partially removed (refer to **Attachment A**).

### 2.3 Delegated authority to consider alterations to designations

The Team Leader – Planning Central/South (Plans and Places Tier 5) has delegated authority, in accordance with Schedule 2A of the Auckland Council Delegations: Chief Executive Officer (updated February 2017), to exercise the Council's functions, powers, duties and discretions under the Resource Management Act 1991 in relation to Section 182 to approve a removal of a designation.

The section 182 request to remove the designation can therefore be considered by the Team Leader – Central/South and confirmed or declined.

### 2.4 Relevant Statutory Provisions

Section 182 of the RMA allows a requiring authority to remove a designation or part of a designation if it no longer considers it to be necessary. This section also applies to a notice by a territorial authority, to withdraw its own designation or part of a designation within its own district.

Section 182(2) states that as soon as reasonably practicable the territorial authority shall, without using the process in Schedule 1, amend its district plan accordingly. If the territorial authority considers that the effect of the removal of part of a designation on the remaining designation is more than minor, it may, within 20 working days of receipt of a section 182 notice, decline to remove that part of the designation.

It is considered that KiwiRail has provided sufficient justification for the partial removal of Designation 6303 Avondale Southdown Railway Line for the following reasons:

- The land identified to be uplifted from the designation will not utilised for the intended project, and is not required for ongoing operation of the existing rail network; and
- The effects of the partial removal will be less than minor.

### **3.0 RECOMMENDATION**

That pursuant to Section 182 of the Resource Management Act 1991 that the partial removal of Designation 6303 Avondale Southdown Railway Line be **CONFIRMED** and the Auckland Unitary Plan Operative in part designation overlay be amended accordingly.

Prepared by:

and P

Nicholas Lau, Principal Planner, Planning Central/South

Date: 21 December 2018

Confirmed by:

Mendal

Marc Dendale, Team Leader, Planning Central/South

Date: 7 January 2019

## 4.0 DETERMINATION

That the above partial removal of Designation 6303 has been considered under Delegated Authority by the Auckland Council and is hereby **CONFIRMED** in accordance with Section 182 of the Resource Management Act 1991 and that the Auckland Unitary Plan (Operative in Part) be amended accordingly without further formality.

Signed:

Marc Dendale, Team Leader, Planning Central/South

Date: 7 January 2019

### SCHEDULE OF ATTACHMENTS:

Attachment A: KiwiRail s182 Notice of Removal



**Attachment A** 



13 November 2018

General Manager Plans and Places Auckland Council Private Bag 92300 Victoria Street West Auckland 1142 **Attn: John Duguid** 

Dear John

# RE: NOTICE OF REQUIREMENT UNDER SECTION 182 OF THE RESOURCE MANAGEMENT ACT 1991 TO UPLIFT <u>PART</u> OF DESIGNATION FOR THE AVONDALE SOUTHDOWN LINE IN THE AUCKLAND UNITARY PLAN, OPERATIVE IN PART

KiwiRail Holdings Limited (KiwiRail), as requiring authority, wishes to uplift <u>part</u> of its designation for the Avondale Southdown Railway Line for railway purposes (6303) from four lots of land comprising 76, 76a, 78 and 80 May Road, Mt Roskill, Auckland from the AUP OP. The lots are legally described as;

- Flat 1 DP 111566 & a half share of Lot 213 DP 42513, NA62D/486
- 1/2 Share of Lot 213 DP 42513, NA58B/493
- Lot 214 DP42513, NA60D/877
- Lot 215 DP42513, NA56A/1091

78 May Road 80 May Road

76 May Road

76A May Road

The part of the Designation affected by this Notice is shown on the enclosed Requirement Plan.

Removal of the designation from these properties is required as they are no longer needed for the rail project and will be sold. KiwiRail is the sole owner of the properties.

KiwiRail requests Auckland City Council amend the Designation 6303 Avondale Southdown Railway Line as required by Section 182 of the Resource Management Act 1991.

Please find enclosed a notice to uplift the designation in accordance with Section 182(1) (a) of the Resource Management Act 1991 and title plans showing the area from which the designation is required to be removed.

Please contact me if you have any queries.

Yours faithfully,

Pam Butler Senior RMA Advisor Pam.butler@kiwirail.co.nz

Ph: (04) 4982127



www.kiwirail.co.nz | 0800 801 070 Wellington Railway Station, Bunny Street, Wellington 6011 Private Bag 593, Wellington 6140, New Zealand

## Resource Management Regulations 2003 Schedule 1, Form 23

# Notice of Part Removal of KiwiRail Designation 6303 (Avondale Southdown Railway Line) from Auckland Unitary Plan, Operative in Part

## Section 182 of the Resource Management Act 1991

To: Auckland City Council

KiwiRail Holdings Limited (KiwiRail) gives notice that it requires <u>part</u> of the following designation: <u>6303 Avondale Southdown Railway Line</u> for railway purposes to be removed from four lots of land comprising 76, 76a, 78 and 80 May Road, Mt Roskill, Auckland. The lots are legally described as;

Flat 1 DP 111566 & a half share of Lot 213 DP 42513, NA62D/486	76 May Road
1/2 Share of Lot 213 DP 42513, NA58B/493	76A May Road
Lot 214 DP42513, NA60D/877	78 May Road
Lot 215 DP42513, NA56A/1091	80 May Road

The part of the Designation affected by this Notice is shown on the enclosed Requirement Plan.

Removal of the designation from these properties is required as they are no longer required for the rail project and will be sold.

KiwiRail is the sole owner of the properties.

KiwiRail requests Auckland City Council to amend the Designation <u>6303 Avondale</u> <u>Southdown Railway Line</u> as required by Section 182 of the Resource Management Act 1991.

Signed: Stephanie Campbell GM Strategic Land Use Team On behalf of KiwiRail Holdings Limited

Dated: 13 November 2018


Address for service: KiwiRail Holdings Limited, P O Box 593, Wellington 6140 Telephone: (04)4982127 Fax/email: Pamela.Butler@kiwirail.co.nz Contact person: Pam Butler, Senior Resource Management Act Advisor Section 182 of the Resource Management Act 1991

Requirement Plans showing Part Removal of

KiwiRail Designation 6303 (Avondale Southdown Railway Line) from Auckland Unitary Plan, Operative in Part

Plan 1 Aerial Plan showing areas where s182 action is required outlined in green:

area outlined in green to be <u>removed</u> from Designation 6303



Section182 Resource Management Act 1991 Requirement Plan 11/09/2018

Title Plans are attached.

Designation 6303 to be uplifted from the following properties:

Flat 1 DP 111566 & a half share of Lot 213 DP 42513, NA62D/486	76 May Road
½ Share of Lot 213 DP 42513, NA58B/493	76A May Road
Lot 214 DP42513, NA60D/877	78 May Road
Lot 215 DP42513, NA56A/1091	80 May Road

Page | 2

Section182 Resource Management Act 1991 Requirement Plan 11/09/2018



# COMPOSITE COMPUTER REGISTER UNDER LAND TRANSFER ACT 1952

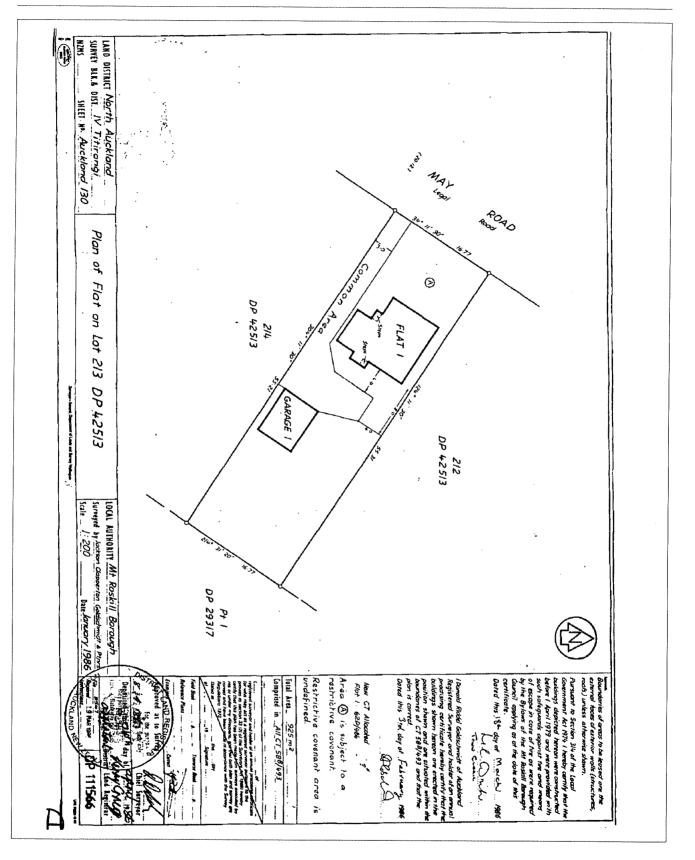


Search Copy

Identifier	NA62D/486
Land Registration District	North Auckland
Date Issued	13 May 1987

Prior References NA58B/493			
Estate	Fee Simple - 1/2 share		
Area	925 square metres more or less		
Legal Description	Lot 213 Deposited Plan 42513		
Purpose	Railway purposes		
<b>Proprietors</b> Her Majesty the Qu	een		
Estate	Leasehold	Instrument	L B663678.4
		Term	999 years as from and including 1.6.1986
Legal Description	Flat 1 Deposited Plan 111566		· · ·
<b>Proprietors</b> Her Majesty the Que	een		
NA62D/486 issued · Land Covenant in Le	Flat 1 DP 111566 for the space of 999 year - 13.5.1987 at 2.22 pm (Affects Fee Simple) ease B663678.4 - 13.5.1987 at 2.22 pm (Aff way over part marked B on DP 415734 creater	) fects Fee Simple	)
at 9:16 am		ted by Easemen	t instrument 9518217.2 - 20.2.2013
Appurtenant hereto i	s a right of way created by Easement Instru	iment 9318217.2	2 - 20.2.2013 at 9:16 am
Subject to a mainten Majesty the Queen c	ance and access easement (in gross) over pa reated by Easement Instrument 9318217.3 -	rt marked B on I 20.2.2013 at 9:1	DP 415734 in favour of Her 16 am
Subject to a right (in by Easement Instrum	gross) of way over part marked B on DP 4 nent 9362136.1 - 12.4.2013 at 9:50 am	15734 in favour o	of Her Majesty the Queen created
9401339.1 Variation 3:06 pm	of the conditions of the easement created b	y Easement Instr	rument 9318217.3 - 17.5.2013 at
Subject to a right (in Favour of Vector Lin	gross) to convey gas over part marked C or nited created by Easement Instrument 96508	n DP 463308 and 357.1 - 22.4.2014	l part marked I on DP 436045 in 4 at 2:30 pm
Subject to a right (in and part marked I on 9650857.2 - 22.4.20	gross) to convey telecommunications & con DP 436045 in favour of Vector Communic 14 at 2:30 pm	mputer media ov ations Limited c	er part marked B on DP 415734 reated by Easement Instrument
Subject to a right (in 136045 in favour of	gross) to convey electricity over part market Vector Limited created by Easement Instru	ed B on DP 4157 ment 9650857.3	'34 and part marked I on DP - 22.4.2014 at 2:30 pm
9889372.1 Certificat 2014 that the within	e under section 148 of the Nga Mana When land is RFR land as defined in section 118 a osal, including leasing of the land) - 10.11.2	ua o Tamaki Ma and is subject to :	kaurau Collective Redress Act

## Identifier NA62D/486





# COMPUTER FREEHOLD REGISTER UNDER LAND TRANSFER ACT 1952



**Search Copy** 

IdentifierNA58B/493Land Registration DistrictNorth AucklandDate Issued01 November 1985

Prior References NA23C/1385

Estate	Fee Simple - 1/2 share
Area	925 square metres more or less
Legal Description	Lot 213 Deposited Plan 42513
Purpose	Railway purposes

### Proprietors

Her Majesty the Queen

### Interests

B663678.4 Lease of Flat 1 Plan 11156 for the space of 999 years as from and including 1.6.1986 Composite CT NA62D/486 issued - 13.5.1987 at 2.22 pm

Land Covenant in Lease B663678.4 - 13.5.1987 at 2.22 pm

Subject to a right of way over part marked B on DP 415734 created by Easement Instrument 9318217.2 - 20.2.2013 at 9:16 am

Appurtenant hereto is a right of way created by Easement Instrument 9318217.2 - 20.2.2013 at 9:16 am

Subject to a maintenance and access easement (in gross) over part marked B on DP 415734 in favour of Her Majesty the Queen created by Easement Instrument 9318217.3 - 20.2.2013 at 9:16 am

Subject to a right (in gross) of way over part marked B on DP 415734 in favour of Her Majesty the Queen created by Easement Instrument 9362136.1 - 12.4.2013 at 9:50 am

9401339.1 Variation of the conditions of the easement created by Easement Instrument 9318217.3 - 17.5.2013 at 3:06 pm

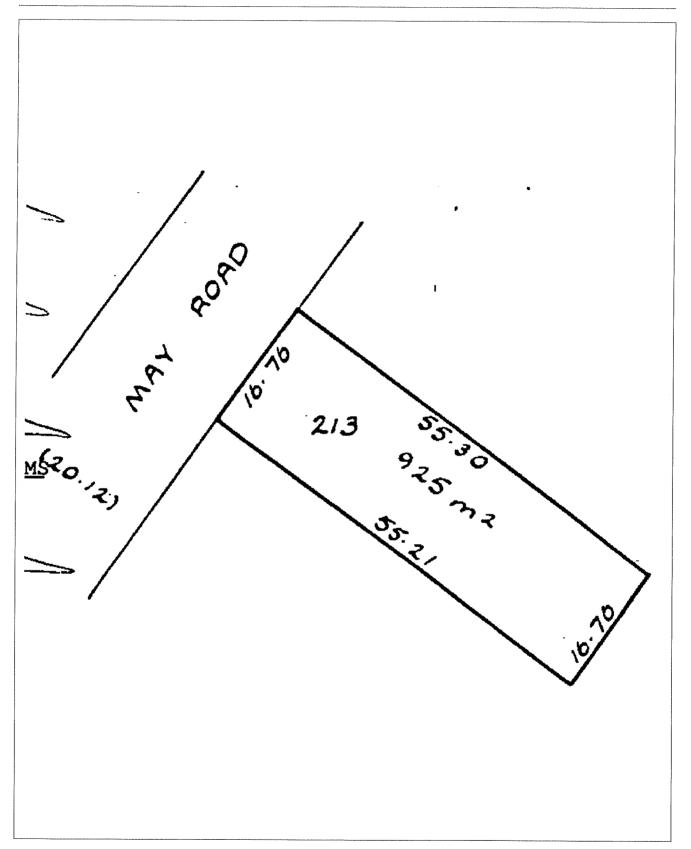
Subject to a right (in gross) to convey gas over part marked C on DP 463308 and over part marked I on DP 436045 in favour of Vector Limited created by Easement Instrument 9650857.1 - 22.4.2014 at 2:30 pm

Subject to a right (in gross) to convey telecommunications & computer media over part marked B on DP 415734 and part marked I on DP 436045 in favour of Vector Communications Limited created by Easement Instrument 9650857.2 - 22.4.2014 at 2:30 pm

Subject to a right (in gross) to convey electricity over part marked B on DP 415734 and part marked I on DP 436045 in favour of Vector Limited created by Easement Instrument 9650857.3 - 22.4.2014 at 2:30 pm

9889372.1 Certificate under section 148 of the Nga Mana Whenua o Tamaki Makaurau Collective Redress Act 2014 that the within land is RFR land as defined in section 118 and is subject to Subpart 1 of Part 4 of the Act (which restricts disposal, including leasing of the land) - 10.11.2014 at 7:00 am

Identifier NA58B/493





# COMPUTER FREEHOLD REGISTER UNDER LAND TRANSFER ACT 1952



Search Copy

IdentifierNA60D/877Land Registration DistrictNorth AucklandDate Issued04 July 1986

Prior References NA52D/1402

Estate	Fee Simple
Area	976 square metres more or less
Legal Description	Lot 214 Deposited Plan 42513
Purpose	Railway purposes

### Proprietors

Her Majesty the Queen

### Interests

Subject to a right of way over part marked C on DP 415734 created by Easement Instrument 9318217.2 - 20.2.2013 at 9:16 am

Appurtenant hereto is a right of way created by Easement Instrument 9318217.2 - 20.2.2013 at 9:16 am

Subject to a maintenance and access easement (in gross) over part marked C on DP 415734 in favour of Her Majesty the Queen created by Easement Instrument 9318217.3 - 20.2.2013 at 9:16 am

Subject to a right (in gross) of way over part marked C on DP 415734 in favour of Her Majesty the Queen created by Easement Instrument 9362136.1 - 12.4.2013 at 9:50 am

9401339.1 Variation of the conditions of the easement created by Easement Instrument 9318217.3 - 17.5.2013 at 3:06 pm

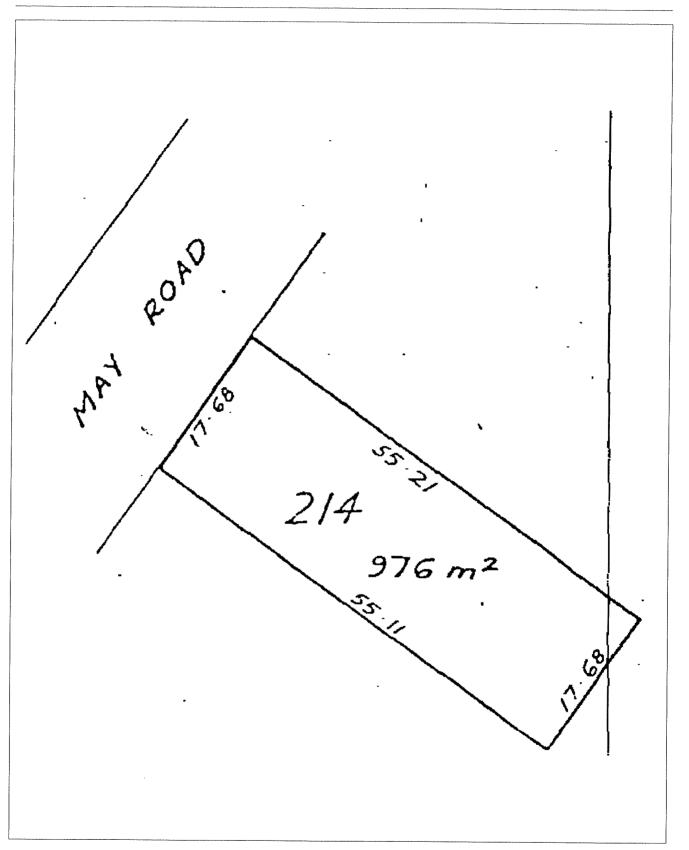
Subject to a right (in gross) to convey gas over part marked B on DP 463308 in favour of Vector Limited created by Easement Instrument 9650857.1 - 22.4.2014 at 2:30 pm

Subject to a right (in gross) to convey telecommunications & computer media over part marked C on DP 415734 in favour of Vector Communications Limited created by Easement Instrument 9650857.2 - 22.4.2014 at 2:30 pm

Subject to a right (in gross) to convey electricity over part marked C on DP 415734 in favour of Vector Limited created by Easement Instrument 9650857.3 - 22.4.2014 at 2:30 pm

9889372.1 Certificate under section 148 of the Nga Mana Whenua o Tamaki Makaurau Collective Redress Act 2014 that the within land is RFR land as defined in section 118 and is subject to Subpart 1 of Part 4 of the Act (which restricts disposal, including leasing of the land) - 10.11.2014 at 7:00 am

Identifier NA60D/877





# COMPUTER FREEHOLD REGISTER UNDER LAND TRANSFER ACT 1952



Search Copy

IdentifierNA56A/1091Land Registration DistrictNorth AucklandDate Issued21 May 1985

Prior References NA1300/20

Estate	Fee Simple
Area	973 square metres more or less
Legal Description	Lot 215 Deposited Plan 42513
Purpose	Railway purposes

### Proprietors

Her Majesty the Queen

#### Interests

Appurtenant hereto is a right of way created by Easement Instrument 9318217.2 - 20.2.2013 at 9:16 am

Subject to a maintenance and access easement (in gross) over part marked D on DP 415734 in favour of Her Majesty the Queen created by Easement Instrument 9318217.3 - 20.2.2013 at 9:16 am

Subject to a right (in gross) of way over part marked D on DP 415734 in favour of Her Majesty the Queen created by Easement Instrument 9362136.1 - 12.4.2013 at 9:50 am

9401339.1 Variation of the conditions of the easement created by Easement Instrument 9318217.3 - 17.5.2013 at 3:06 pm

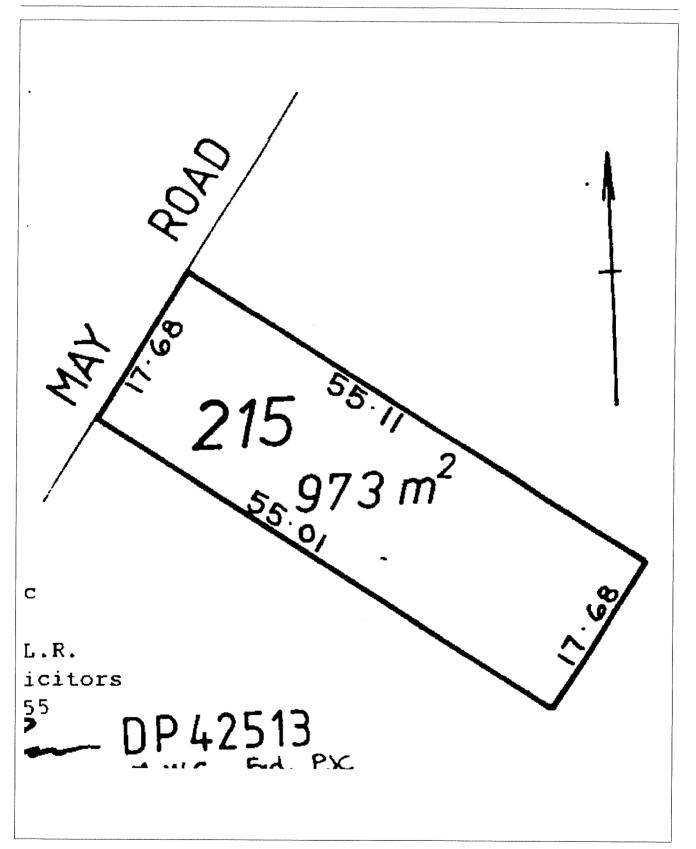
Subject to a right (in gross) to convey gas over part marked A on DP 463308 in favour of Vector Limited created by Easement Instrument 9650857.1 - 22.4.2014 at 2:30 pm

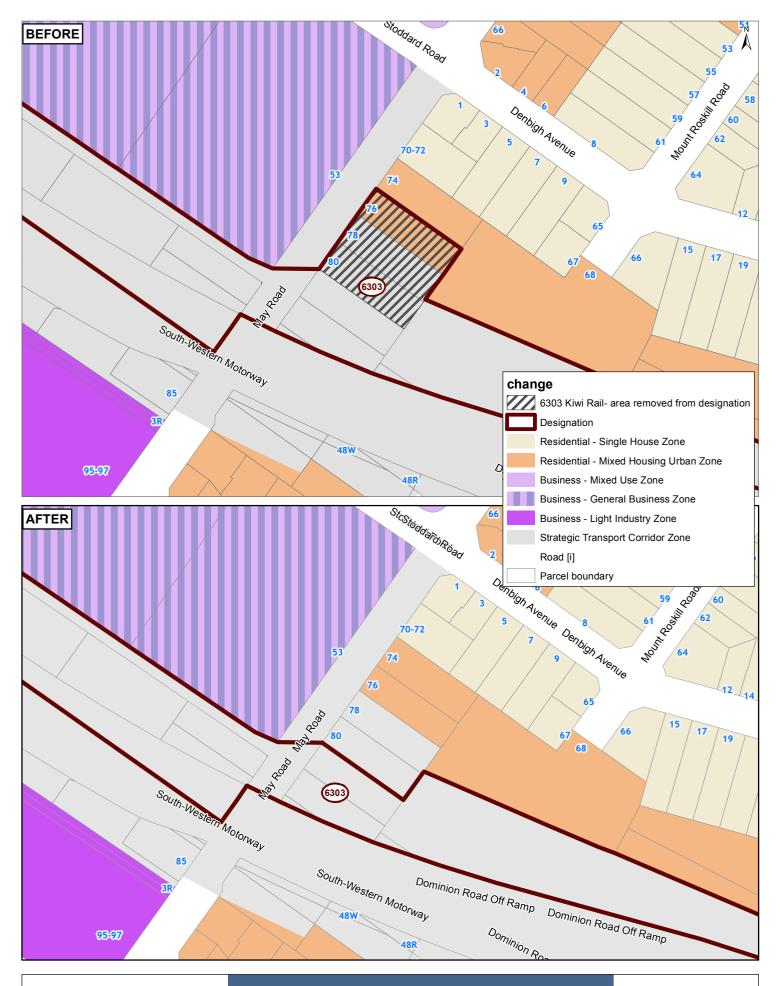
Subject to a right (in gross) to convey telecommunications & computer media over part marked D on DP 415734 in favour of Vector Communications Limited created by Easement Instrument 9650857.2 - 22.4.2014 at 2:30 pm

Subject to a right (in gross) to convey electricity over part marked D on DP 415734 in favour of Vector Limited created by Easement Instrument 9650857.3 - 22.4.2014 at 2:30 pm

9889372.1 Certificate under section 148 of the Nga Mana Whenua o Tamaki Makaurau Collective Redress Act 2014 that the within land is RFR land as defined in section 118 and is subject to Subpart 1 of Part 4 of the Act (which restricts disposal, including leasing of the land) - 10.11.2014 at 7:00 am

Identifier NA56A/1091







Whilst due care has been taken, Auckland Council gives no warranty as to the accuracy and completeness of any information on this map/plan and accepts no liability for any error, omission or use of the information. Date: 22/01/2019 DESIGNATION 6303 KIWI RAIL Area removed from designation

